### **MOHANLAL SUKHADIA UNIVERSITY,**

### UDAIPUR

### (AQAR 2022-23)



# **Criterion IV**

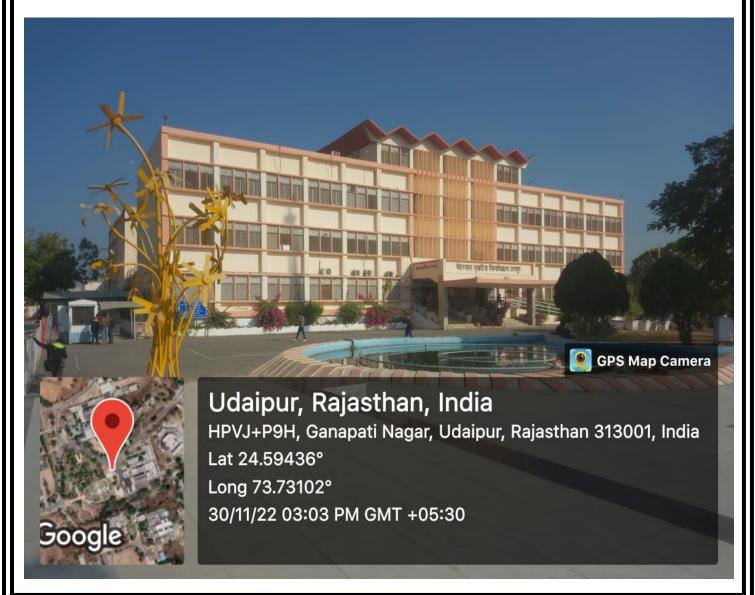
### **Infrastructure and Learning Resources**

Metric 4.3.1:

Number of classrooms and seminar halls with ICT enabled facilities such as LCD, smart board, Wi-Fi/LAN, audio video recording facilities during the latest academic year

### MOHANLAL SUKHADIA UNIVERSITY, UDAIPUR




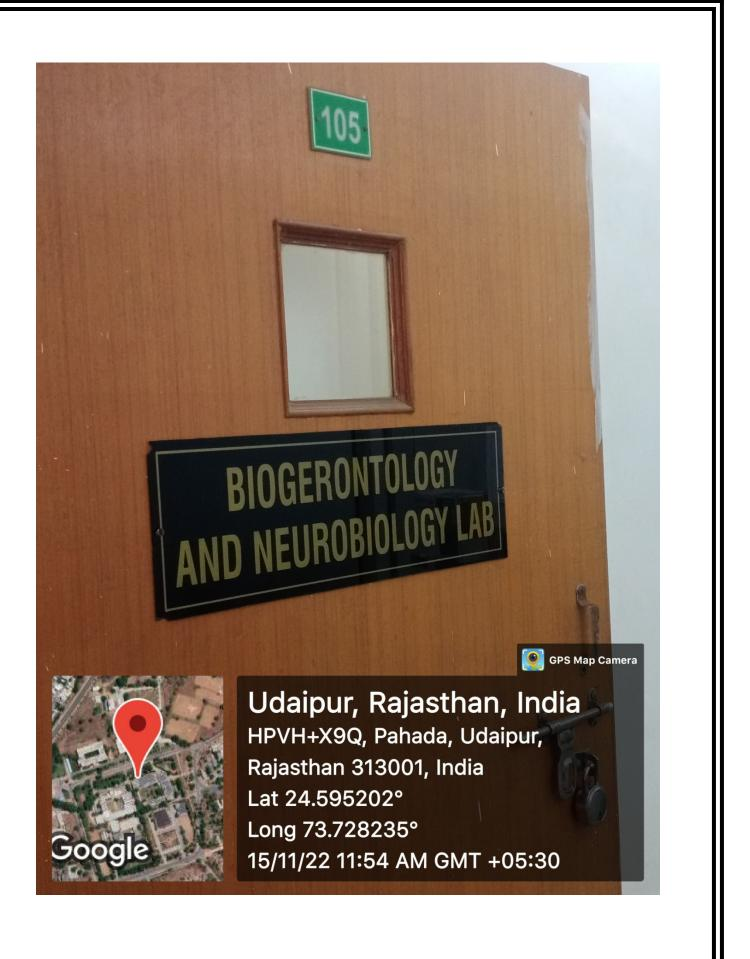


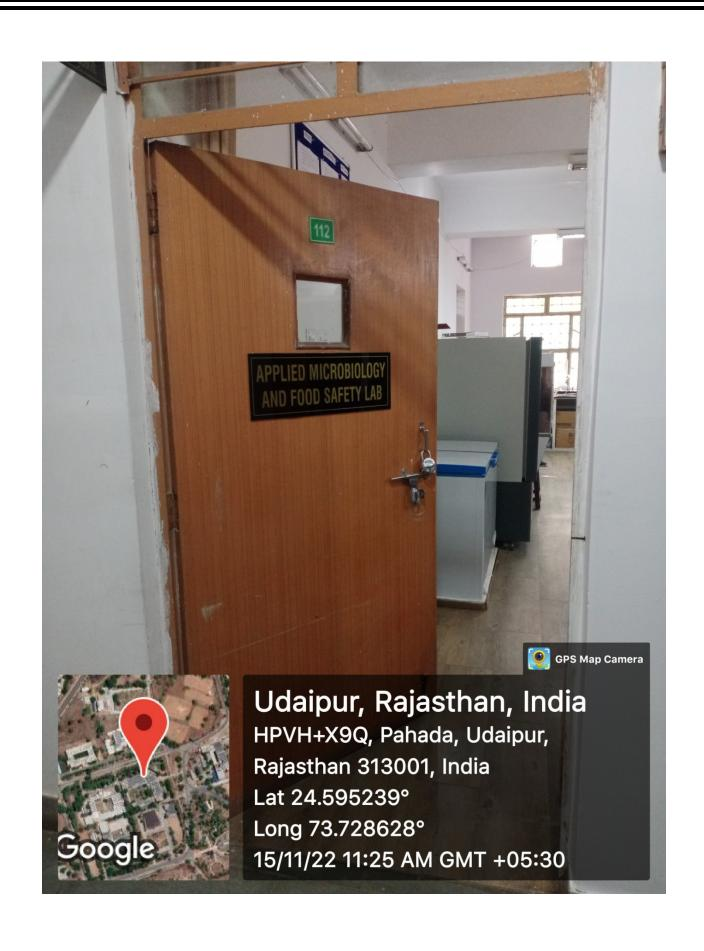
# **Faculty of Science**

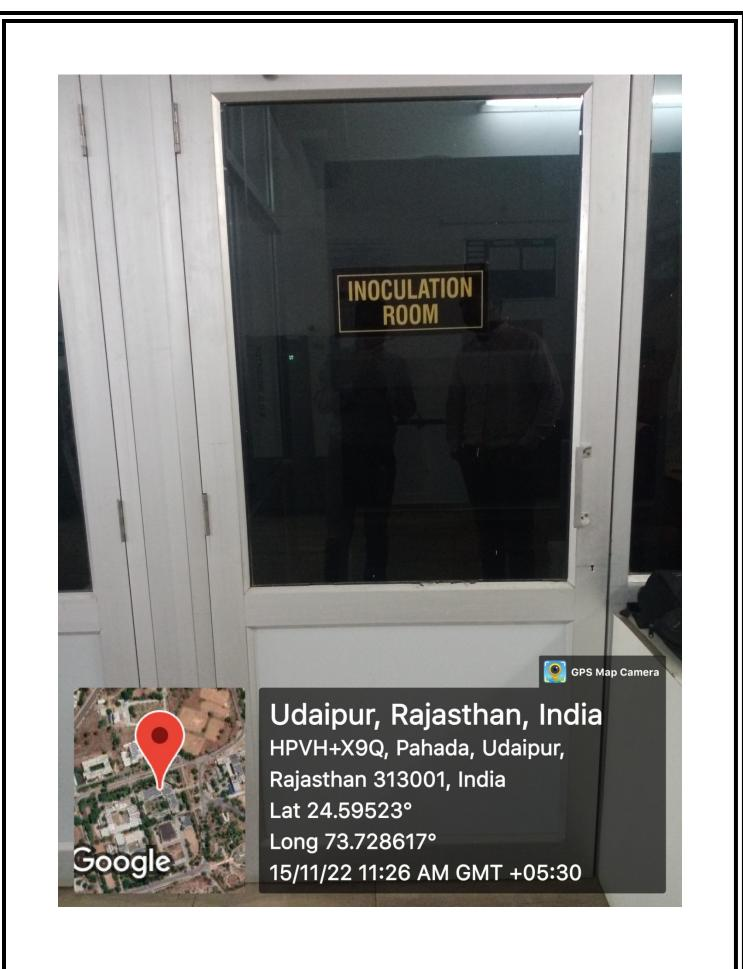


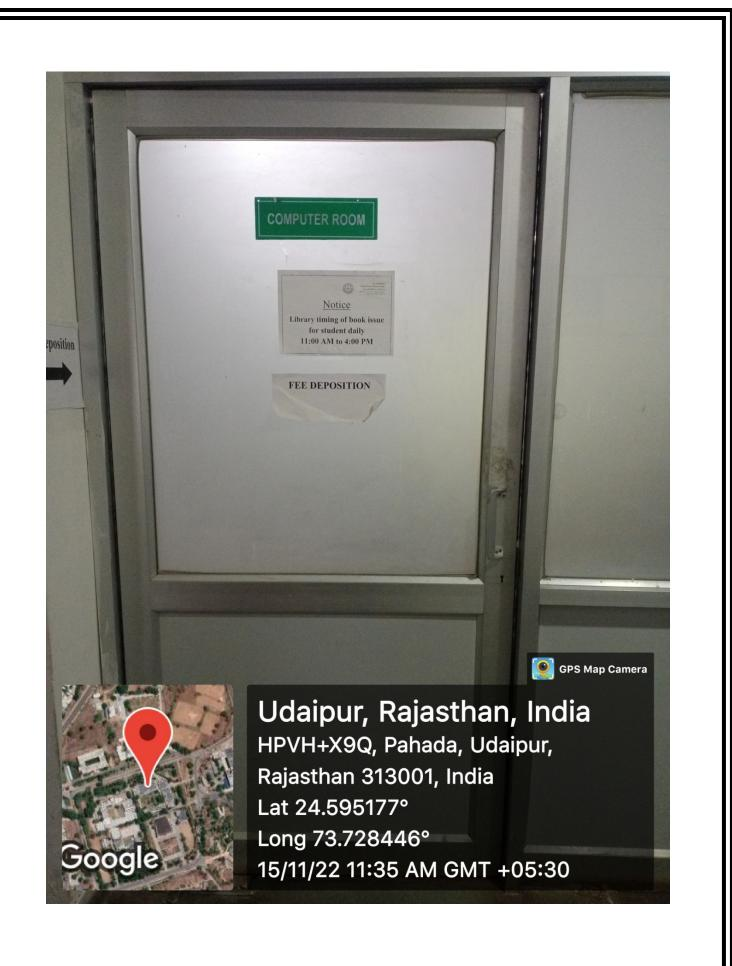
# **Department of Biotechnology**









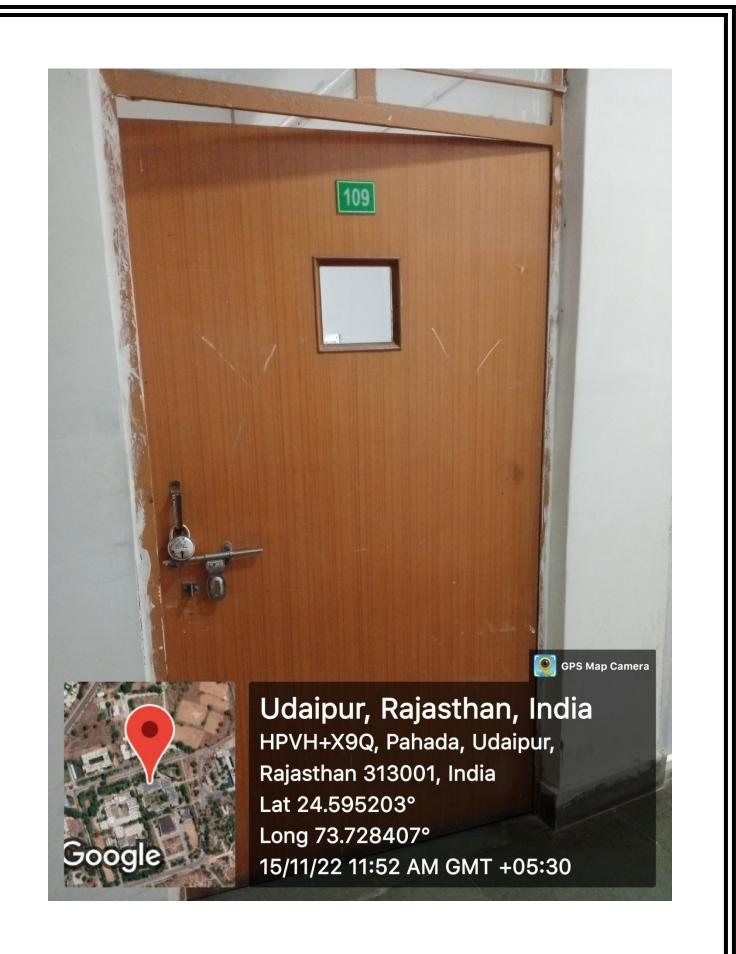


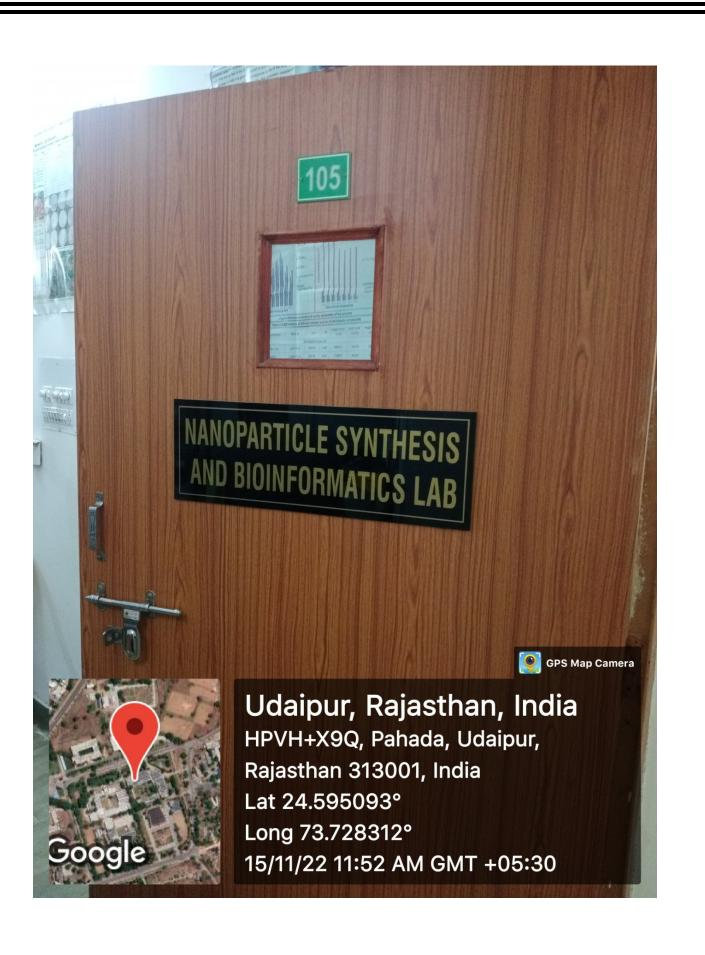


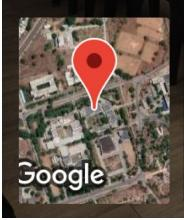




15/11/22 11:49 AM GMT +05:30







Udaipur, Rajasthan, India HPVH+X9Q, Pahada, Udaipur, Rajasthan 313001, India Lat 24.595141° Long 73.728469° 15/11/22 11:32 AM GMT +05:30

GPS Map Camera

## **Department of Botany**

#### GPS Map Camera

### Udaipur, Rajasthan, India

Google

1st Floor, Guruwar Complex, VIP colony 80ft road Savina sector 09, Shiv Park Colony, Shakti Nagar, Udaipur, Rajasthan 313001, India Lat 24.581548° Long 73.71158° 14/11/22 03:56 PM GMT +05:30

DEPARTMENT OF BL UGC SAP & DST-FIST SUPPL

#### 🧕 GPS Map Camera

Streeterer 6

### Udaipur, Rajasthan, India

Google

LIBRARY

141

1st Floor, Guruwar Complex, VIP colony 80ft road Savina sector 09, Shiv Park Colony, Shakti Nagar, Udaipur, Rajasthan 313001, India Lat 24.581633° Long 73.711662° 14/11/22 03:36 PM GMT +05:30





### DEPARTMENT OF BOTANY M.L.S. UNIVERSITY BIOINFORMATICS LAB Supported by. RUSA

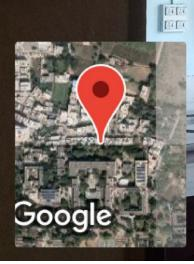


### Udaipur, Rajasthan, India

1st Floor, Guruwar Complex, VIP colony 80ft road Savina sector 09, Shiv Park Colony, Shakti Nagar, Udaipur, Rajasthan 313001, India Lat 24.581641° Long 73.711662° 14/11/22 03:34 PM GMT +05:30

💽 GPS Map Camera





शास्त्र प्रयोगशाला

वट.

Udaipur, Rajasthan, India HPJ6+WFX, Shiv Park Colony, Shakti Nagar, Udaipur, Rajasthan 313001, India Lat 24.582093° Long 73.711499° 14/11/22 03:38 PM GMT +05:30

**GPS Map Camera** 



### Udaipur, Rajasthan, India

C.P MALIK

Central Lab. (PG)

140

1st Floor, Guruwar Complex, VIP colony 80ft road Savina sector 09, Shiv Park Colony, Shakti Nagar, Udaipur, Rajasthan 313001, India Lat 24.581676° Long 73.711634° 14/11/22 03:42 PM GMT +05:30

GPS Map Camera



### Udaipur, Rajasthan, India

M.Sc.I

39

RENOVATED UNDER RUSA


M.SC. FINAL

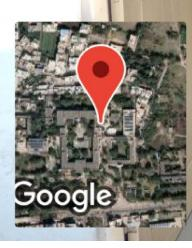
GPS Map Camera

1st Floor, Guruwar Complex, VIP colony 80ft road Savina sector 09, Shiv Park Colony, Shakti Nagar, Udaipur, Rajasthan 313001, India Lat 24.581727° Long 73.711705° 14/11/22 03:44 PM GMT +05:30



14/11/22 03:48 PM GMT +05:30





प्रथम वर्ष स्पति शास्त्र प्रयोग शाल

> **Udaipur, Rajasthan, India** Deepak Rawal Office, HPJ6+JQH, Shiv Park Colony, Shakti Nagar, Udaipur, Rajasthan 313001, India

GPS Map Camera

Lat 24.581458° Long 73.711777° 14/11/22 04:01 PM GMT +05:30

144




Udaipur, Rajasthan, India HPJ6+CG8, Shiv Park Colony, Shakti Nagar, Udaipur, Rajasthan 313001, India Lat 24.581187° Long 73.71147° 14/11/22 04:05 PM GMT +05:30


PLANT BIOTECHNOLOGY

LABORATORY

160

💽 GPS Map Camera







)r.Mukesh Meena

Udaipur, Rajasthan, India HPJ6+6GQ, Shiv Park Colony, Shakti Nagar, Udaipur, Rajasthan 313001, India Lat 24.580652° Long 73.71158° 15/11/22 01:50 PM GMT +05:30

0

💽 GPS Map Camera

LABORATORY OF PHYTOPATHOLOGY AND MICROBIAL BIOTECHNOLOGY

153

Dr. Mukesh Meena ASSISTANT PROFESSOR

# PLANT BIOENERGETICS & BIOTECHNOLOGY LABORATORY

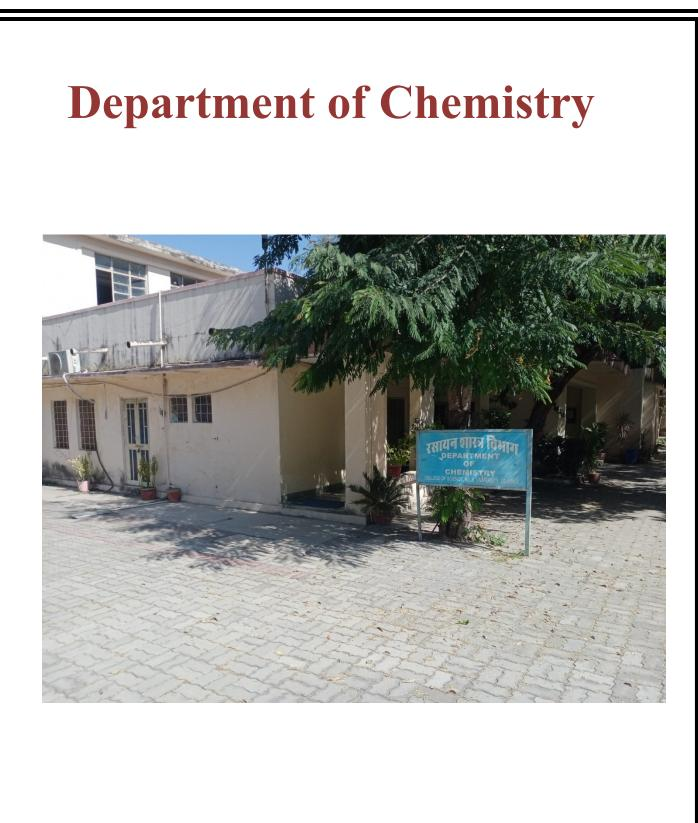
BLUE STAR



Udaipur, Rajasthan, India Maharana Bhupal Campus, HPJ6+9MF, Durga Nursery Road, Shiv Park Colony, Shakti Nagar, Udaipur, Rajasthan 313001, India Lat 24.580682° Long 73.711662°


GPS Map Camera

15/11/22 01:52 PM GMT +05:30

















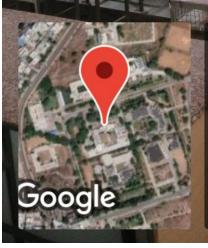




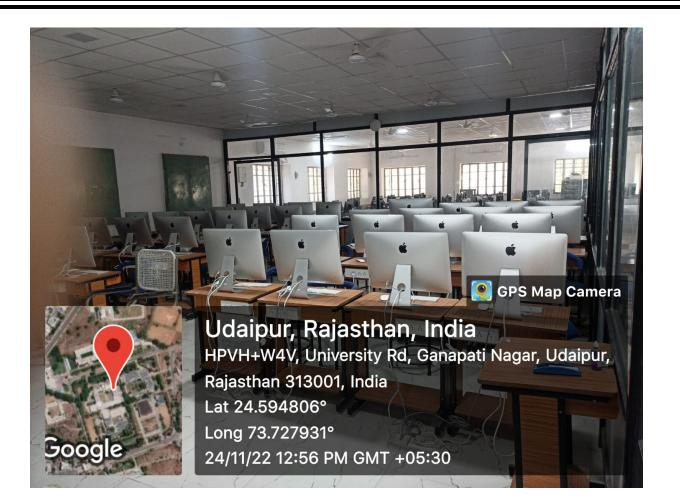
### **Department of Computer Science**



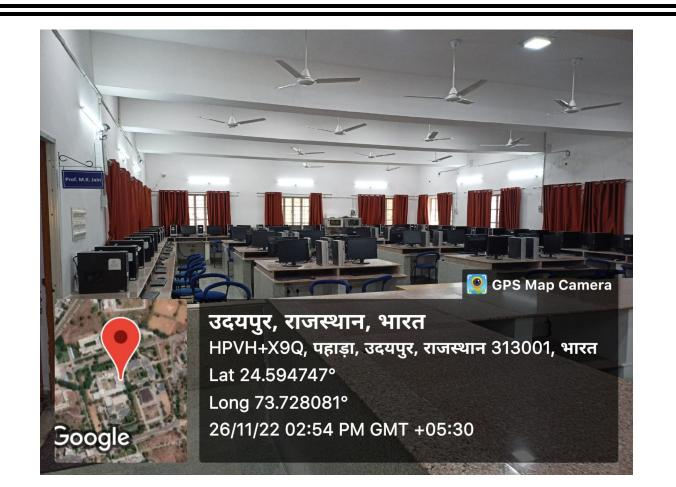




Udaipur, Rajasthan, India HPVH+W3W, University Rd, Pahada, Udaipur, Rajasthan 313001, India Lat 24.594886° Long 73.727629° 21/12/22 02:02 PM GMT +05:30











Udaipur, Rajasthan, India HPVH+W3W, University Rd, Pahada, Udaipur, Rajasthan 313001, India Lat 24.594902° Long 73.727606° 12/02/24 01:37 PM GMT +05:30

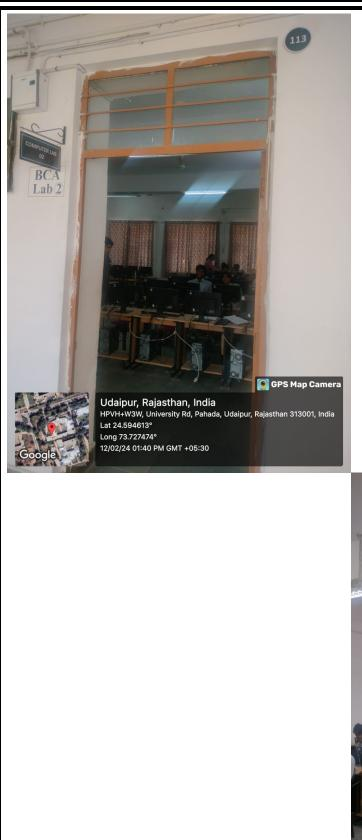


# Informatics & Computational Sciences














Udaipur, Rajasthan, India HPVH+W3W, University Rd, Pahada, Udaipur, Rajasthan 313001, India Lat 24.594621° Long 73.72748° 12/02/24 01:41 PM GMT +05:30



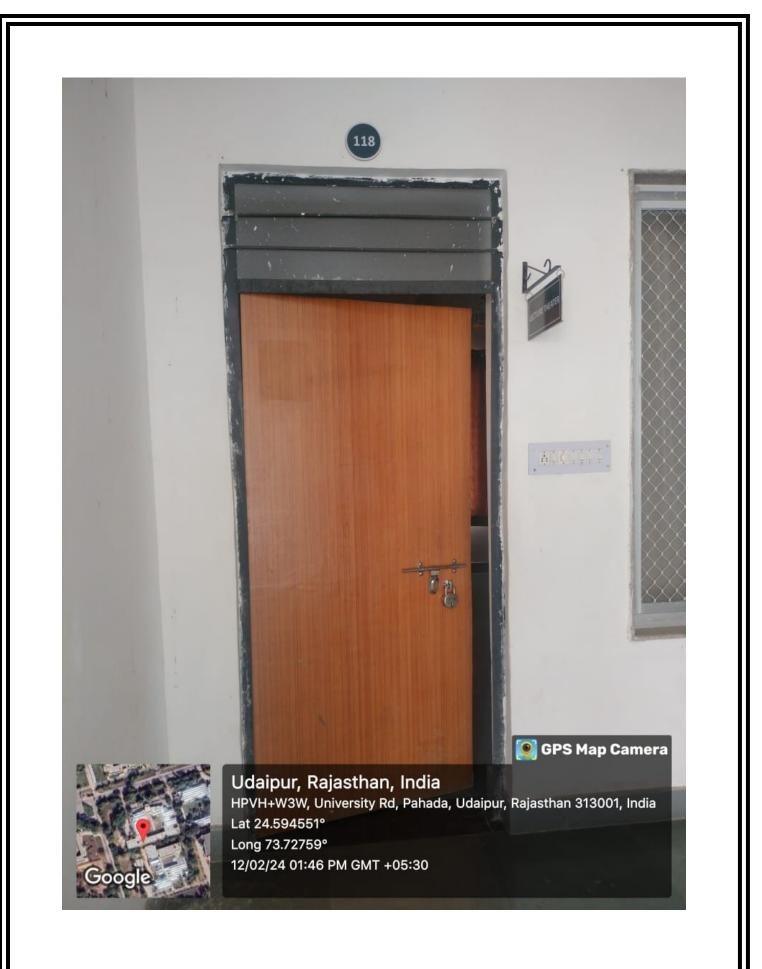





















THEATER

#### Udaipur, Rajasthan, India HPVH+W4V, University Rd, Ganapati Nagar, Udaipur, Rajasthan 313001, India Lat 24.594486° Long 73.727915° 12/02/24 01:51 PM GMT +05:30

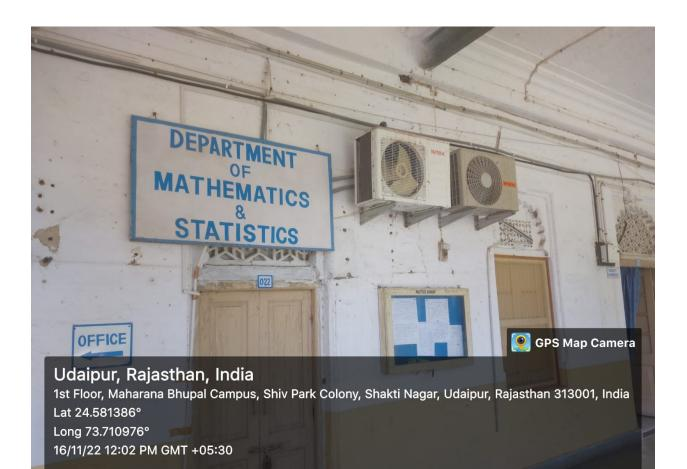
👰 GPS Map Camera

LECTURE THEAT





# Department of Maths & Statistics





Udaipur, Rajasthan, India HPJ6+CG8, Shiv Park Colony, Shakti Nagar, Udaipur, Rajasthan 313001, India Lat 24.580824° Long 73.711049° 16/11/22 11:38 AM GMT +05:30

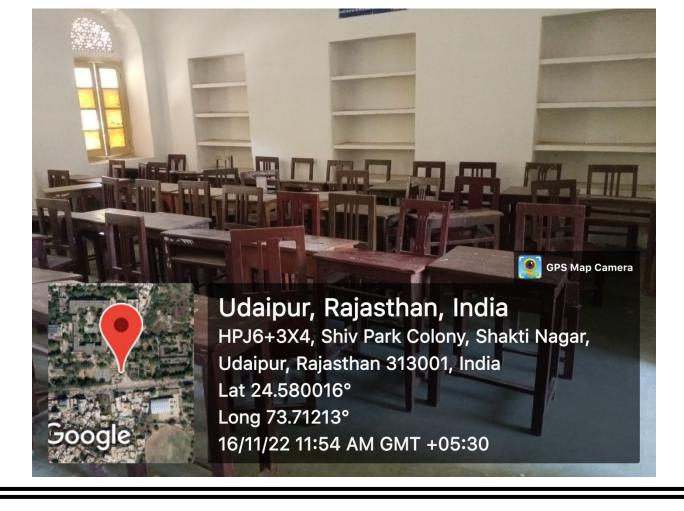
GPS Map Camera





Udaipur, Rajasthan, India 1st Floor, Maharana Bhupal Campus, Shiv Park Colony, Shakti Nagar, Udaipur, Rajasthan 313001, India Lat 24.581386° Long 73.710976° 16/11/22 11:58 AM GMT +05:30



Udaipur, Rajasthan, India 1st Floor, Maharana Bhupal Campus, Shiv Park Colony, Shakti Nagar, Udaipur, Rajasthan 313001, India Lat 24.581386° Long 73.710976° 16/11/22 12:00 PM GMT +05:30








### Udaipur, Rajasthan, India


Maharana Bhupal Campus, HPJ6+9MF, Durga Nursery Road, Shiv Park Colony, Shakti Nagar, Udaipur, Rajasthan 313001, India Lat 24.580715° Long 73.711723° 16/11/22 11:55 AM GMT +05:30

**Mathing** 

GPS Map Camera




## **Department of Pharmaceutical Sciences**



Lat N 24° 35' 49.86996" Long E 73° 43' 51.49128" 13/07/20 11:27 AM

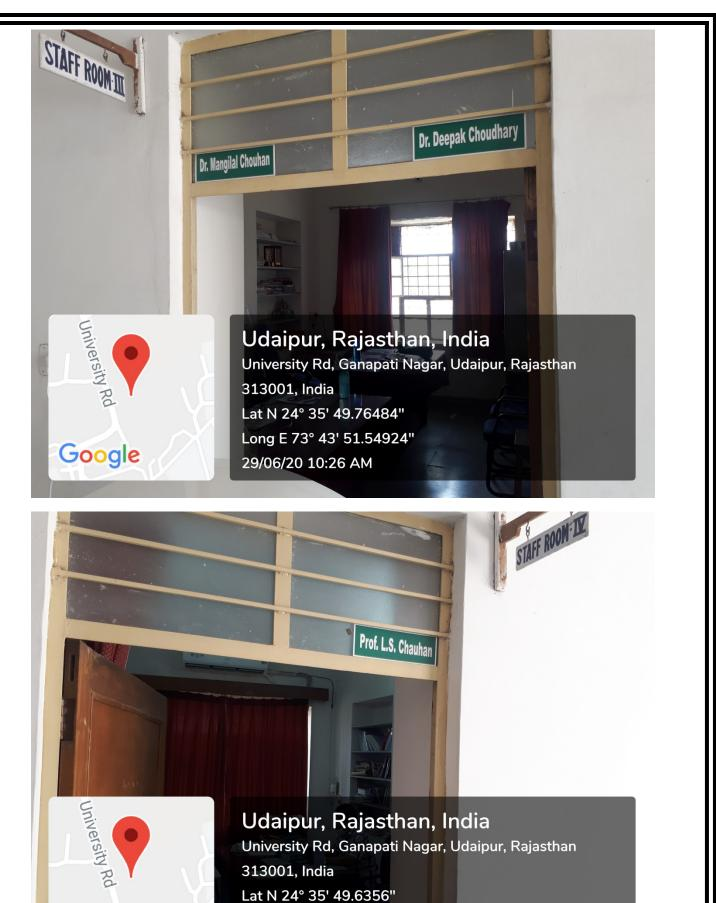
Google





Udaipur, Rajasthan, India Unnamed Road, Shiv Park Colony, Shakti Nagar, Udaipur, Rajasthan 313001, India Lat N 24° 34' 52.8636" Long E 73° 42' 41.37588" 14/07/20 02:57 PM

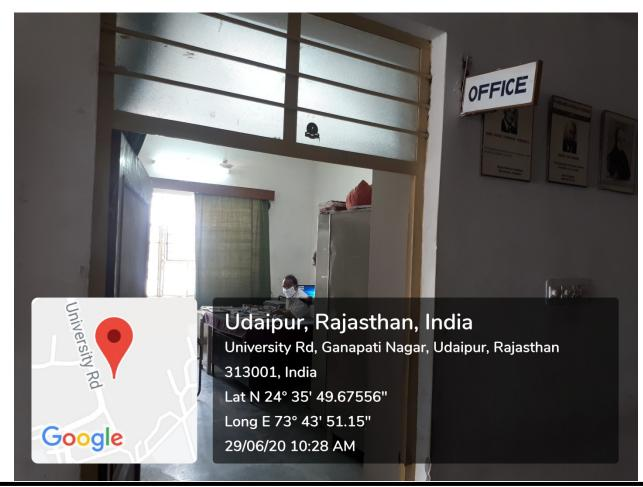




313001, India Lat N 24° 35' 49.6356" Long E 73° 43' 51.46932" 29/06/20 10:26 AM

Google





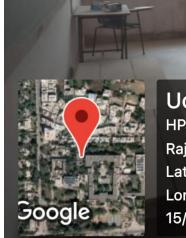


### **Department of Physics**









Udaipur, Rajasthan, India HPJ6+R45, Shiv Park Colony, Shakti Nagar, Udaipur, Rajasthan 313001, India Lat 24.581676° Long 73.710646° 15/11/22 03:25 PM GMT +05:30

👰 GPS Map Camera



Google

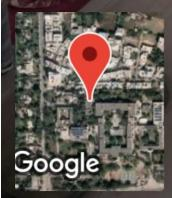
Udaipur, Rajasthan, India HPJ6+R45, Shiv Park Colony, Shakti Nagar, Udaipur, Rajasthan 313001, India Lat 24.581748° Long 73.71063° 15/11/22 03:19 PM GMT +05:30

💽 GPS Map Camera


👰 GPS Map Camera

#### Udaipur, Rajasthan, India HPJ6+R45, Shiv Park Colony, Shakti Nagar, Udaipur, Rajasthan 313001, India Lat 24.581659° Long 73.710645° 15/11/22 03:25 PM GMT +05:30

💽 GPS Map Camera



Udaipur, Rajasthan, India HPJ6+R45, Shiv Park Colony, Shakti Nagar, Udaipur, Rajasthan 313001, India Lat 24.581774° Long 73.710612° 15/11/22 03:17 PM GMT +05:30



Udaipur, Rajasthan, India HPJ6+R45, Shiv Park Colony, Shakti Nagar, Udaipur, Rajasthan 313001, India Lat 24.581716° Long 73.710618° 15/11/22 03:13 PM GMT +05:30

**GPS Map Camera** 




### Lat 24.594958° Long 73.727843° 15/11/22 03:45 PM GMT +05:30

**GPS Map Camera** 


GPS Map Camera

062



Google


#### Udaipur, Rajasthan, India 1st Floor, Maharana Bhupal Campus, Shiv Park Colony, Shakti Nagar, Udaipur, Rajasthan 313001, India Lat 24.581113° Long 73.711016° 16/11/22 11:29 AM GMT +05:30




#### 💽 GPS Map Camera

Lat 24.594958° Long 73.727843° 15/11/22 03:42 PM GMT +05:30

Google





# Udaipur, Rajasthan, India


1st Floor, Maharana Bhupal Campus, Shiv Park Colony, Shakti Nagar, Udaipur, Rajasthan 313001, India Lat 24.581439° Long 73.710973° 15/11/22 03:39 PM GMT +05:30



<complex-block>

 Organization

 Organization

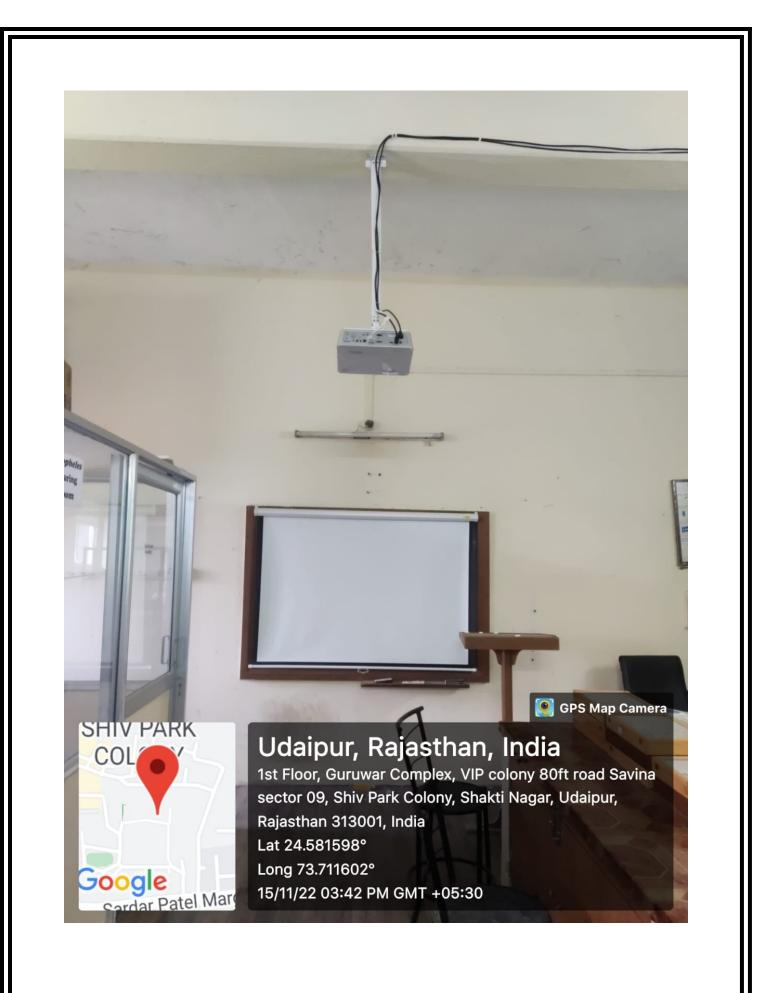




# **Department of Zoology**







#### 🧕 GPS Map Camera

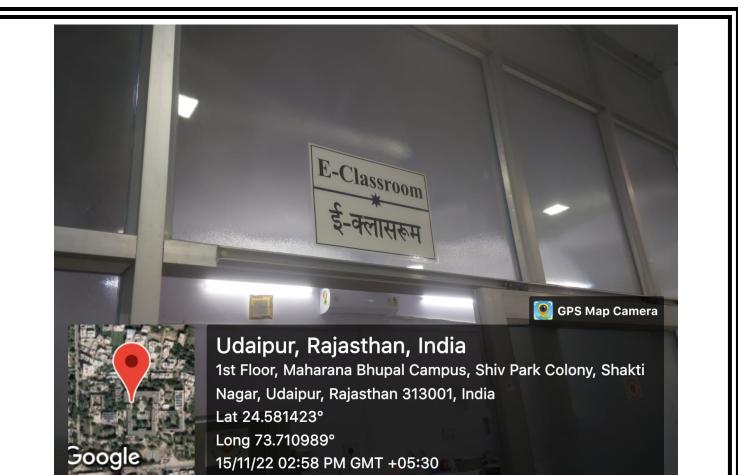
# SHIV PARK COL Google Cardar Patel Marg

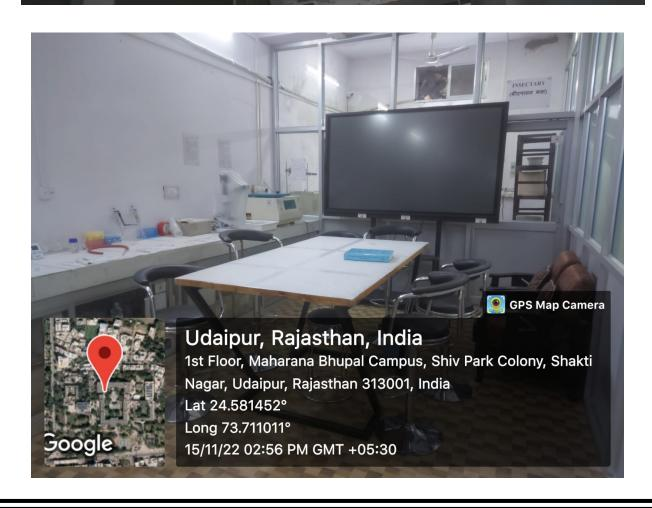
#### Udaipur, Rajasthan, India

SIR RONALD ROSS PG LABORATORY OF ENTOMOLOGY & MOSQUITO REARING ROOM

132

1st Floor, Guruwar Complex, VIP colony 80ft road Savina sector 09, Shiv Park Colony, Shakti Nagar, Udaipur, Rajasthan 313001, India Lat 24.581611° Long 73.711628° 15/11/22 03:42 PM GMT +05:30



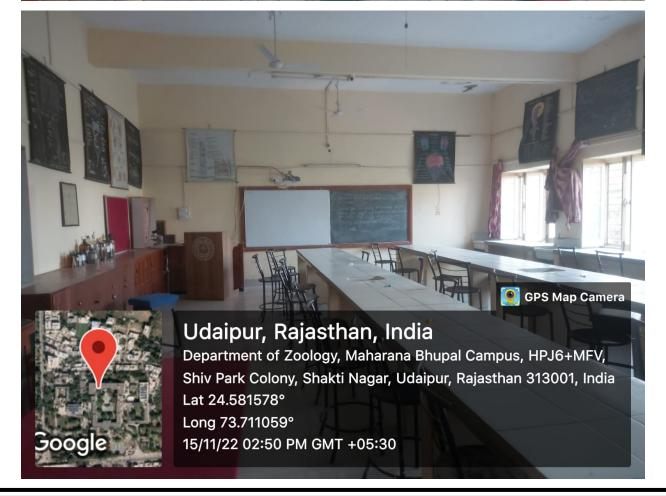




Udaipur, Rajasthan, भारत 1st Floor, Maharana Bhupal Campus, Shiv Park Colony, Shakti Nagar, Udaipur, Rajasthan 313001, भारत Lat 24.581444° Long 73.711° 15/11/22 02:53 PM GMT +05:30

👰 GPS Map Camera

ntre for Public Health Innovation and Incubation (CEPHII) Department of Zoology, University College of Science Molandal Suthadia University, Udaipur (Baj.)



Udaipur, Rajasthan, India HPJ6+MG3, Durga Nursery Road, Shiv Park Colony, Shakti Nagar, Udaipur, Rajasthan 313001, India Lat 24.581685° Long 73.711323° 15/11/22 02:50 PM GMT +05:30

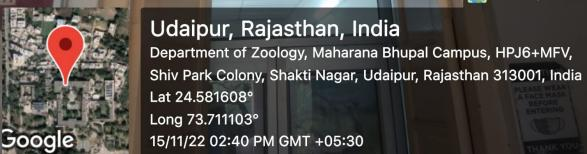
👰 GPS Map Camera

👰 GPS Map Camera



Google

Udaipur, Rajasthan, India Department of Zoology, Maharana Bhupal Campus, HPJ6+MFV, Shiv Park Colony, Shakti Nagar, Udaipur, Rajasthan 313001, India Lat 24.581627° Long 73.711102° 15/11/22 02:40 PM GMT +05:30

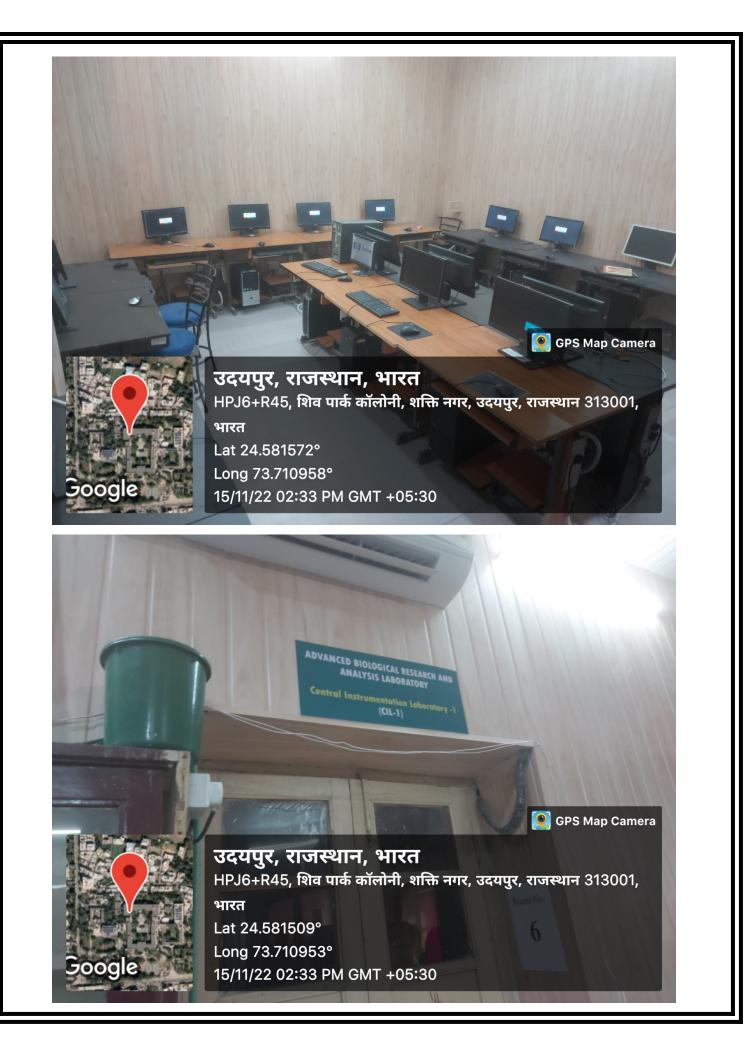



WILDLIFE RESEARCH

👰 GPS Map Camera

 Contraction
 Contraction

 Contraction
 Contraction



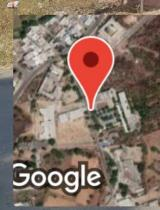


# **Faculty of Law**

#### Udaipur, Rajasthan, India

HPXJ+C5V, University Rd, Pahada, Udaipur, Rajasthan 313001, India Lat 24.598361° Long 73.730032° 30/11/22 02:17 PM GMT +05:30 University College of Law MLSU

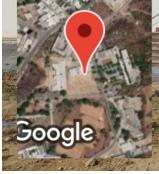
**GPS Map Camera** 



UNIVERSITY COLLE OF LAW

#### Udaipur, Rajasthan, India

हाँ गजेन्ह प्रसाह भवन



Goog


HPXH+8Q3, opposite University College of Law, Gandhi Nagar, Udaipur, Rajasthan 313001, India Lat 24.59813° Long 73.72966° 30/11/22 02:18 PM GMT +05:30 University College of Law MLSU

GPS Map Camera

**GPS Map Camera** 

#### Udaipur, Rajasthan, India


HPXJ+C5M, University Rd, Pahada, Udaipur, Rajasthan 313001, India Lat 24.598585° Long 73.730416° 30/11/22 02:20 PM GMT +05:30 University College of Law MLSU



ALL ALL

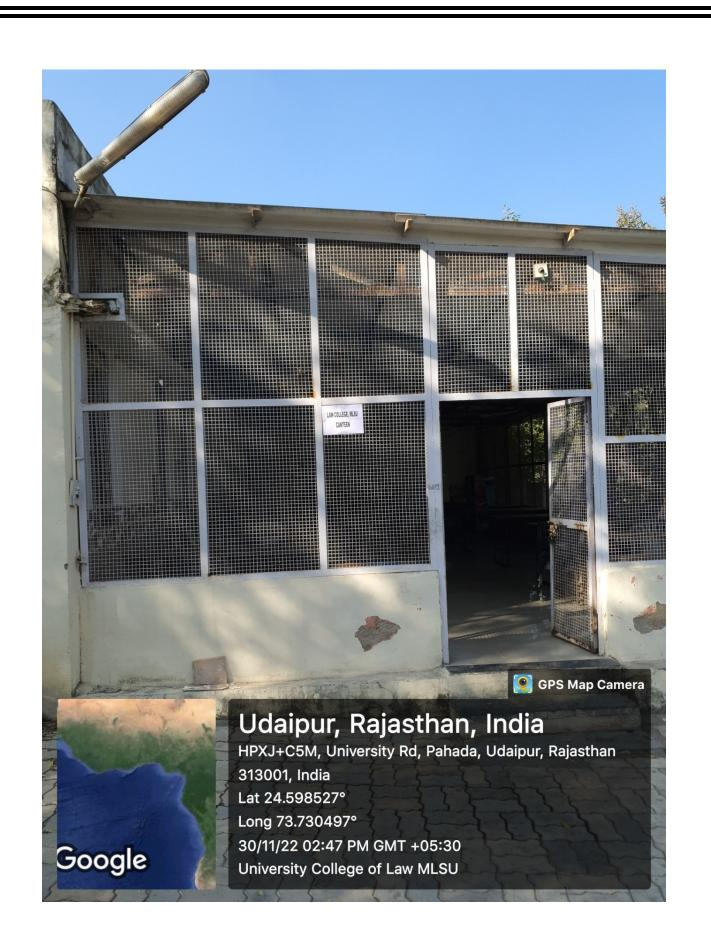
Udaipur, Rajasthan, India HPXJ+C5M, University Rd, Pahada, Udaipur, Rajasthan 313001, India Lat 24.598572° Long 73.730459° 30/11/22 02:20 PM GMT +05:30 University College of Law MLSU

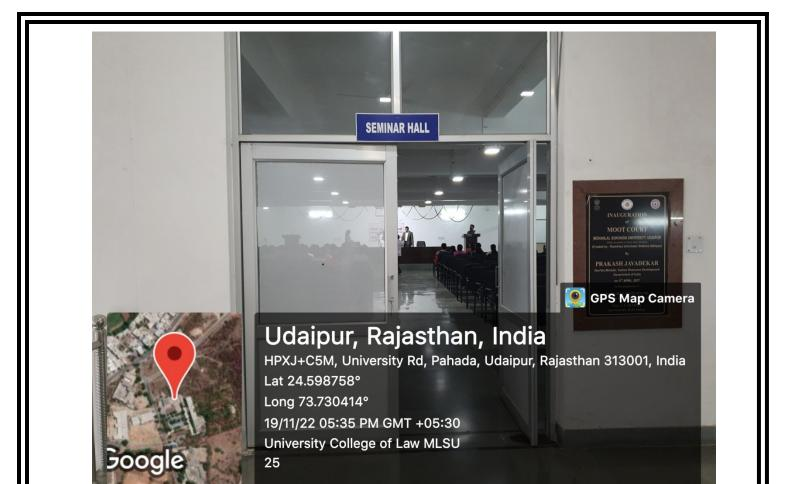
GPS Map Camera





Span is

in the Vist










Udaipur, Rajasthan, India HPXJ+798, Pahada, Udaipur, Rajasthan 313001, India Lat 24.598535° Long 73.730841° 19/11/22 04:58 PM GMT +05:30 University College of Law MLSU 1

💽 GPS Map Camera

विद्यार्थी शाखाः 206





ADSW

Dr. Bhavik Paneri

Udaipur, Rajasthan, India HPXJ+798, Pahada, Udaipur, Rajasthan 313001, India Lat 24.598521° Long 73.73089° 19/11/22 05:01 PM GMT +05:30 University College of Law MLSU 5

203

#### 💽 GPS Map Camera


DEAN

### Udaipur, Rajasthan, India

Google

HPXJ+C5M, University Rd, Pahada, Udaipur, Rajasthan 313001, India Lat 24.598625° Long 73.730882° 19/11/22 05:02 PM GMT +05:30 University College of Law MLSU





Udaipur, Rajasthan, India HPXJ+798, Pahada, Udaipur, Rajasthan 313001, India Lat 24.59852° Long 73.730885° 19/11/22 05:09 PM GMT +05:30 University College of Law MLSU 16

ESTABLISHMENT SECTION

201





Long 73.730693°


19/11/22 05:16 PM GMT +05:30 University College of Law MLSU

20

Good



#### 💽 GPS Map Camera



1121

TT

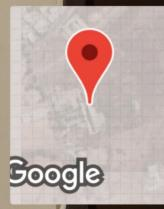
#### Udaipur, Rajasthan, India

HPXJ+C5M, University Rd, Pahada, Udaipur, Rajasthan 313001,

India Lat 24.598643° Long 73.730813° 21/11/22 01:16 PM GMT +05:30 University College of Law MLSU 52







#### Udaipur, Rajasthan, India HPXJ+798, Pahada, Udaipur, Rajasthan 313001, India Lat 24.598514° Long 73.730875° 21/11/22 01:16 PM GMT +05:30 University College of Law MLSU 53

# Udaipur, Rajasthan, India

Google

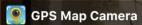
HPXJ+798, Pahada, Udaipur, Rajasthan 313001, India Lat 24.59852° Long 73.730882° 21/11/22 01:17 PM GMT +05:30 University College of Law MLSU 54

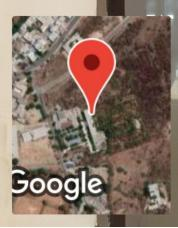
N.B.N

💵 💽 GPS Map Camera



12 C 10





# Udaipur, Rajasthan, India

HPXJ+C5M, University Rd, Pahada, Udaipur, Rajasthan 313001,

India Lat 24.598709° Long 73.730906° 21/11/22 01:17 PM GMT +05:30 University College of Law MLSU 55



Udaipur, Rajasthan, India HPXJ+C5M, University Rd, Pahada, Udaipur, Rajasthan 313001, India Lat 24.598677° Long 73.730889°

110


💽 GPS Map Camera

21/11/22 01:18 PM GMT +05:30

University College of Law MLSU







University College of Law MLSU

58

Google

## Udaipur, Rajasthan, India

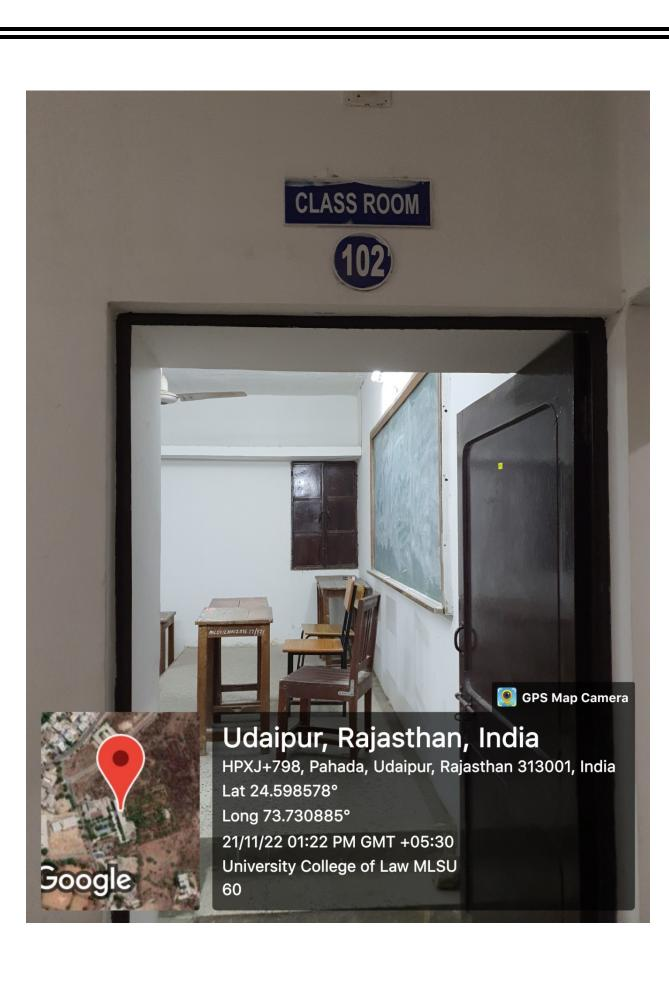
111

Google


HPXJ+798, Pahada, Udaipur, Rajasthan 313001, India Lat 24.598574° Long 73.730892° 21/11/22 01:21 PM GMT +05:30 University College of Law MLSU 59

11/LAW/2016-17/86

💽 GPS Map Camera







Udaipur, Rajasthan, India HPXJ+798, Pahada, Udaipur, Rajasthan 313001, India Lat 24.598549° Long 73.730902° 21/11/22 01:23 PM GMT +05:30 University College of Law MLSU 62

💽 GPS Map Camera



पुस्तकालय



Udaipur, Rajasthan, India HPXJ+798, Pahada, Udaipur, Rajasthan 313001, India Lat 24.598254° Long 73.730834° 21/11/22 01:26 PM GMT +05:30 University College of Law MLSU 64



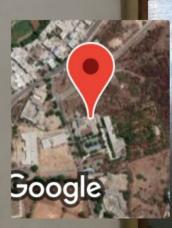
**200**d

Udaipur, Rajasthan, India HPXJ+798, Pahada, Udaipur, Rajasthan 313001, India Lat 24.598247° Long 73.731046° 21/11/22 01:31 PM GMT +05:30 University College of Law MLSU 67 NUMBER ADDR

**GPS Map Camera** 

# CPS Map Camera Chaipur, Rajasthan, India HPXJ+798, Pahada, Udaipur, Rajasthan 313001, India Lat 24.598247° Long 73.731046° 21/11/22 01:32 PM GMT +05:30 University College of Law MLSU 68

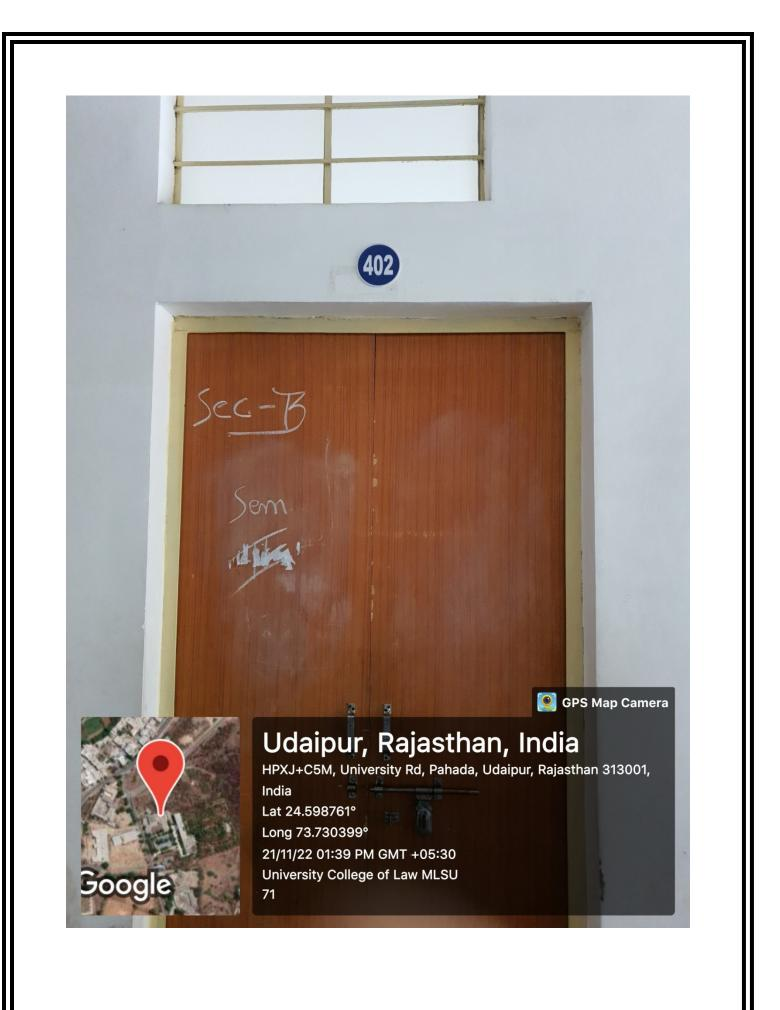
#### 👰 GPS Map Camera

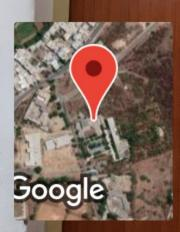


#### Udaipur, Rajasthan, India

401

HPXJ+C5M, University Rd, Pahada, Udaipur, Rajasthan 313001, India Lat 24.598762° Long 73.730409° 21/11/22 01:38 PM GMT +05:30 University College of Law MLSU 69





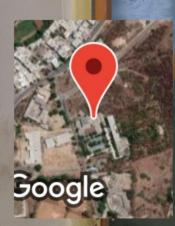
HPXJ+C5M, University Rd, Pahada, Udaipur, Rajasthan 313001,

💽 GPS Map Camera

India Lat 24.598759° Long 73.730406° 21/11/22 01:39 PM GMT +05:30 University College of Law MLSU 72

💽 GPS Map Camera

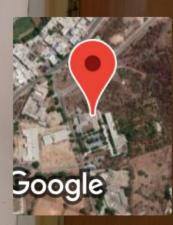
+ ROOM NO.- 401 to



## Udaipur, Rajasthan, India

HPXJ+C5M, University Rd, Pahada, Udaipur, Rajasthan 313001, India Lat 24.598759° Long 73.730407° 21/11/22 01:40 PM GMT +05:30 University College of Law MLSU 73

💽 GPS Map Camera

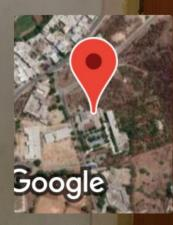


## Udaipur, Rajasthan, India

HPXJ+C5M, University Rd, Pahada, Udaipur, Rajasthan 313001,

India Lat 24.598756° Long 73.730426° 21/11/22 01:41 PM GMT +05:30 University College of Law MLSU 75

### GPS Map Camera

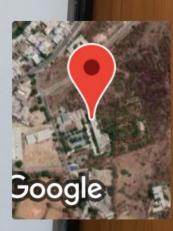


## Udaipur, Rajasthan, India

HPXJ+C5M, University Rd, Pahada, Udaipur, Rajasthan 313001,

India Lat 24.598748° Long 73.730421° 21/11/22 01:42 PM GMT +05:30 University College of Law MLSU 76

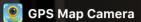


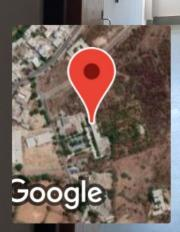


602

HPXJ+C5M, University Rd, Pahada, Udaipur, Rajasthan 313001,

India Lat 24.598647° Long 73.730804° 21/11/22 01:48 PM GMT +05:30 University College of Law MLSU



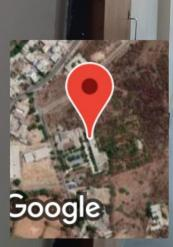


1

603

HPXJ+C5M, University Rd, Pahada, Udaipur, Rajasthan 313001, India Lat 24.59864° Long 73.730802° 21/11/22 01:49 PM GMT +05:30 University College of Law MLSU 79

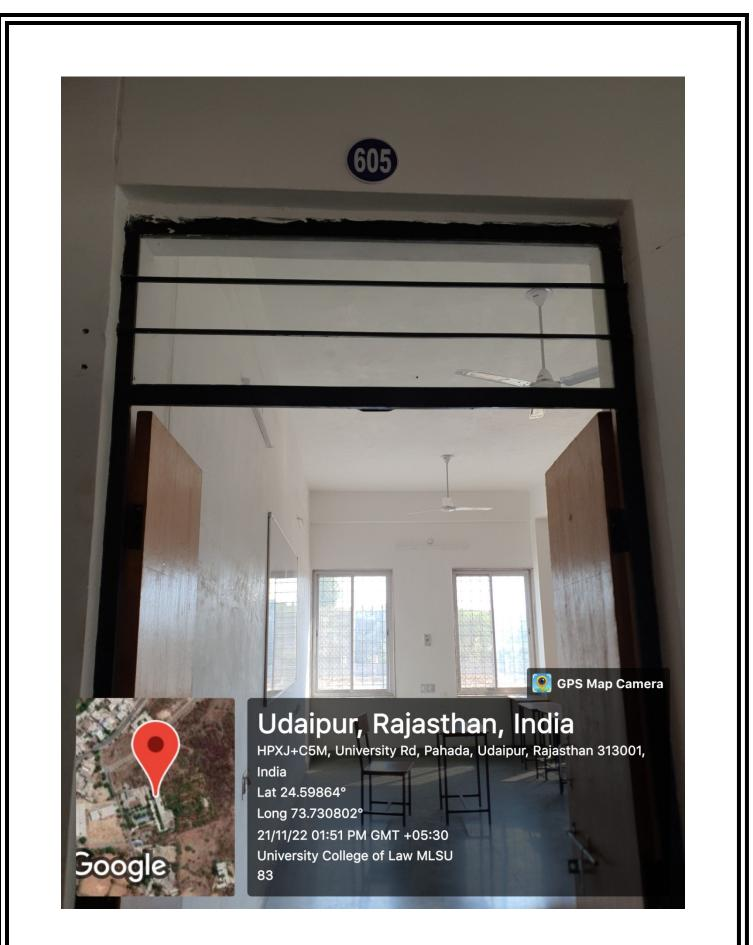
### 💽 GPS Map Camera



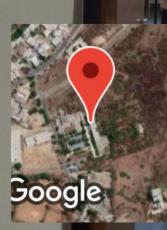
## Udaipur, Rajasthan, India

604

HPXJ+C5M, University Rd, Pahada, Udaipur, Rajasthan 313001, India Lat 24.59864° Long 73.730802° 21/11/22 01:50 PM GMT +05:30 University College of Law MLSU 81



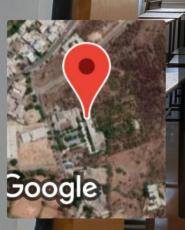
### 💽 GPS Map Camera



## Udaipur, Rajasthan, India

606

HPXJ+C5M, University Rd, Pahada, Udaipur, Rajasthan 313001, India Lat 24.59864° Long 73.730802° 21/11/22 01:52 PM GMT +05:30 University College of Law MLSU 85




1

607

HPXJ+C5M, University Rd, Pahada, Udaipur, Rajasthan 313001, India Lat 24.59864° Long 73.730802° 21/11/22 01:53 PM GMT +05:30 University College of Law MLSU 87

💽 GPS Map Camera



608

HPXJ+C5M, University Rd, Pahada, Udaipur, Rajasthan 313001,

GPS Map Camera

- India Lat 24.59864°
- Long 73.730802°

1

- 21/11/22 01:54 PM GMT +05:30 University College of Law MLSU
- 89


-

## GPS Map Camera Udaipur, Rajasthan, India

HPXJ+C5M, University Rd, Pahada, Udaipur, Rajasthan 313001,

India Lat 24.59864° Long 73.730802° 21/11/22 01:55 PM GMT +05:30 University College of Law MLSU 91

Google



HPXJ+C5M, University Rd, Pahada, Udaipur, Rajasthan 313001,

**GPS Map Camera** 

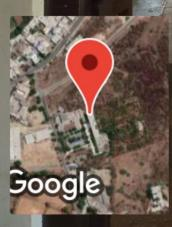
India Lat 24.598608° Long 73.730863° 21/11/22 12:56 PM GMT +05:30 University College of Law MLSU 28

CLASS ROOM

# ° CLASS ROOM <sup>»</sup>

210



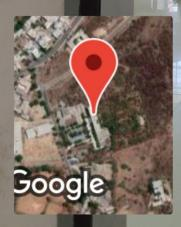


## Udaipur, Rajasthan, India

HPXJ+C5M, University Rd, Pahada, Udaipur, Rajasthan 313001, India

Lat 24.598752° Long 73.730796° 21/11/22 12:57 PM GMT +05:30 University College of Law MLSU 30

### 💽 GPS Map Camera




## Udaipur, Rajasthan, India

HPXJ+C5M, University Rd, Pahada, Udaipur, Rajasthan 313001,

India Lat 24.59864° Long 73.730851° 21/11/22 01:15 PM GMT +05:30 University College of Law MLSU 48

FREE STATE

# MOOT COURT

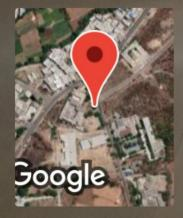


Udaipur, Rajasthan, India HPXH+GX8, Gandhi Nagar, Udaipur, Rajasthan 313001, India Lat 24.599053° Long 73.729581° 21/11/22 02:24 PM GMT +05:30 University College of Law MLSU 94

💽 GPS Map Camera



1.7777



2

## Udaipur, Rajasthan, India

HPXH+GX8, Gandhi Nagar, Udaipur, Rajasthan 313001, India Lat 24.599053° Long 73.729581° 21/11/22 02:24 PM GMT +05:30 University College of Law MLSU 95

### 💽 GPS Map Camera

## Udaipur, Rajasthan, India

Google

STORE

214

HPXJ+C5M, University Rd, Pahada, Udaipur, Rajasthan 313001, India Lat 24.598633° Long 73.730825° 21/11/22 12:25 PM GMT +05:30 University College of Law MLSU 26

## **Faculty of Earth Science**

## • Department of Environment Science





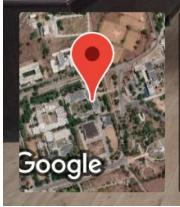
Udaipur, Rajasthan, India HPVH+X9Q, Pahada, Udaipur, Rajasthan 313001, India Lat 24.594966° Long 73.728826° 15/11/22 12:34 PM GMT +05:30

GPS Map Camera

**GPS Map Camera** 



Udaipur, Rajasthan, India HPVH+X9Q, Pahada, Udaipur, Rajasthan 313001, India Lat 24.59494° Long 73.728871° 15/11/22 12:20 PM GMT +05:30



Google

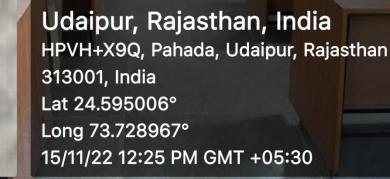
Udaipur, Rajasthan, India HPVH+X9Q, Pahada, Udaipur, Rajasthan 313001, India Lat 24.595041° Long 73.72883° 15/11/22 12:23 PM GMT +05:30

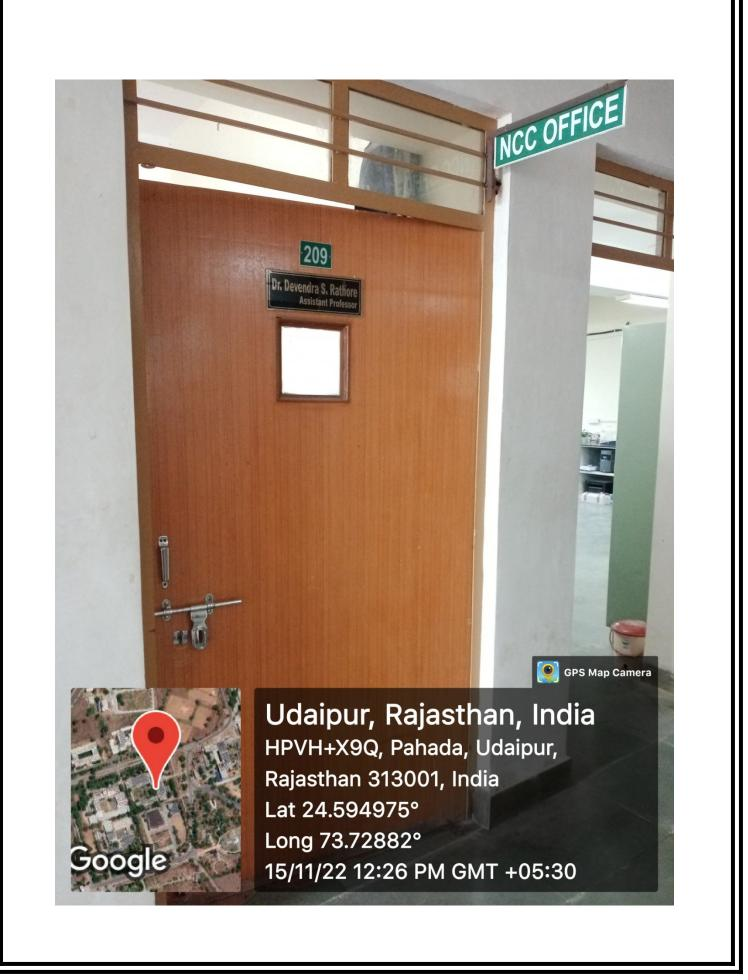
GPS Map Camera

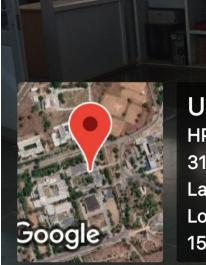
1111

 $\odot$ 

GPS Map Camera







Google

Udaipur, Rajasthan, India HPVH+X9Q, Pahada, Udaipur, Rajasthan 313001, India Lat 24.595107° Long 73.728754° 15/11/22 12:29 PM GMT +05:30

**GPS Map Camera** 

👰 GPS Map Camera

Udaipur, Rajasthan, India HPVH+X9Q, Pahada, Udaipur, Rajasthan 313001, India Lat 24.595105° Long 73.728789° 15/11/22 12:23 PM GMT +05:30

## • Department of Geology





### Udaipur, Rajasthan, India

00

M.L.S.U., 51, Saraswati Marg, Mahaveer Colony, G-3, Saraswati Marg, Govindpura, Subhash Nagar, Udaipur, Rajasthan 313001, India Lat 24.58052° Long 73.713432° 16/11/22 02:19 PM GMT +05:30



16/11/22 02:00 PM GMT +05:30

### Udaipur, Rajasthan, India

Google

M.L.S.U., 51, Saraswati Marg, Mahaveer Colony, G-3, Saraswati Marg, Govindpura, Subhash Nagar, Udaipur, Rajasthan 313001, India Lat 24.580446° Long 73.713739° 16/11/22 02:04 PM GMT +05:30

🧕 GPS Map Camera



Udaipur, Rajasthan, भारत M.L.S.U., 51, Saraswati Marg, Mahaveer Colony, G-3, Saraswati Marg, Govindpura, Subhash Nagar, Udaipur, Rajasthan 313001, भारत Lat 24.58042° Long 73.713756° 16/11/22 02:31 PM GMT +05:30

💽 GPS Map Camera

**GPS Map Camera** 



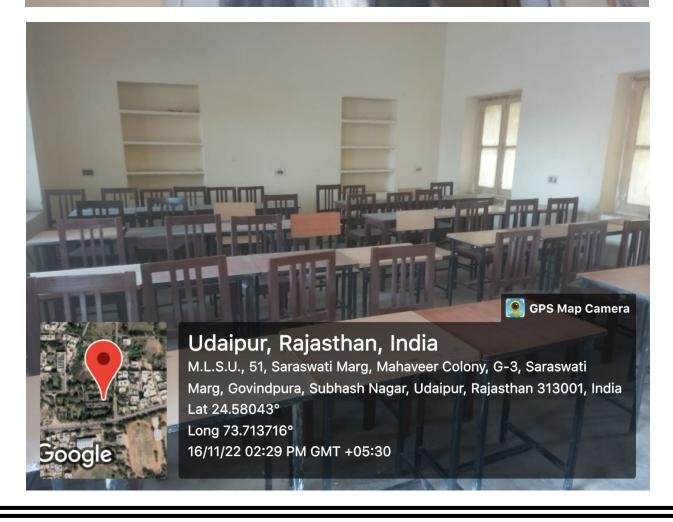
Udaipur, Rajasthan, भारत


M.L.S.U., 51, Saraswati Marg, Mahaveer Colony, G-3, Saraswati Marg, Govindpura, Subhash Nagar, Udaipur, Rajasthan 313001, भारत Lat 24.58042° Long 73.713756° 16/11/22 02:31 PM GMT +05:30





M.L.S.U., 51, Saraswati Marg, Mahaveer Colony, G-3, Saraswati Marg, Govindpura, Subhash Nagar, Udaipur, Rajasthan 313001, India Lat 24.580388° Long 73.713358° 16/11/22 02:27 PM GMT +05:30





oogle

M.L.S.U., 51, Saraswati Marg, Mahaveer Colony, G-3, Saraswati Marg, Govindpura, Subhash Nagar, Udaipur, Rajasthan 313001, India Lat 24.58042° Long 73.713724° 16/11/22 02:29 PM GMT +05:30

**GPS Map Camera** 





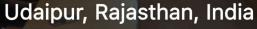
Google

Udaipur, Rajasthan, India

M.L.S.U., 51, Saraswati Marg, Mahaveer Colony, G-3, Saraswati Marg, Govindpura, Subhash Nagar, Udaipur, Rajasthan 313001, India Lat 24.580624° Long 73.713446°

16/11/22 02:18 PM GMT +05:30

🔰 GPS Map Camera



M.L.S.U., 51, Saraswati Marg, Mahaveer Colony, G-3, Saraswati Marg, Govindpura, Subhash Nagar, Udaipur, Rajasthan 313001, India Lat 24.580464° Long 73.713417°

16/11/22 02:11 PM GMT +05:30



GEOMAGNETH

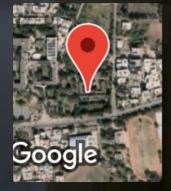
M.L.S.U., 51, Saraswati Marg, Mahaveer Colony, G-3, Saraswati Marg, Govindpura, Subhash Nagar, Udaipur, Rajasthan 313001, India Lat 24.580599° Long 73.713629° 16/11/22 02:20 PM GMT +05:30

💽 GPS Map Camera



SIP AS





## Udaipur, Rajasthan, India

M.L.S.U., 51, Saraswati Marg, Mahaveer Colony, G-3, Saraswati Marg, Govindpura, Subhash Nagar, Udaipur, Rajasthan 313001, India Lat 24.580431° Long 73.713378° 16/11/22 02:04 PM GMT +05:30

### Udaipur, Rajasthan, India M.L.S.U., 51, Saraswati Marg, Mahaveer



M.L.S.U., 51, Saraswati Marg, Mahaveer Colony, G-3, Saraswati Marg, Govindpura, Subhash Nagar, Udaipur, Rajasthan 313001, India Lat 24.580416° Long 73.71339° 16/11/22 02:05 PM GMT +05:30

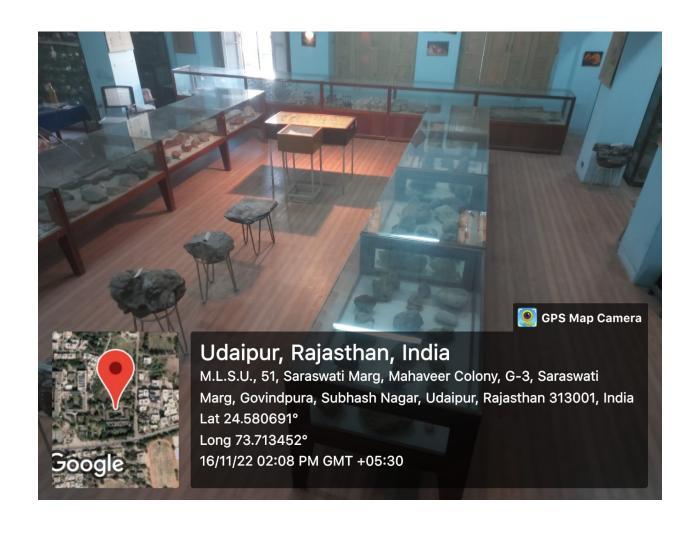
### 👰 GPS Map Camera

💽 GPS Map Camera



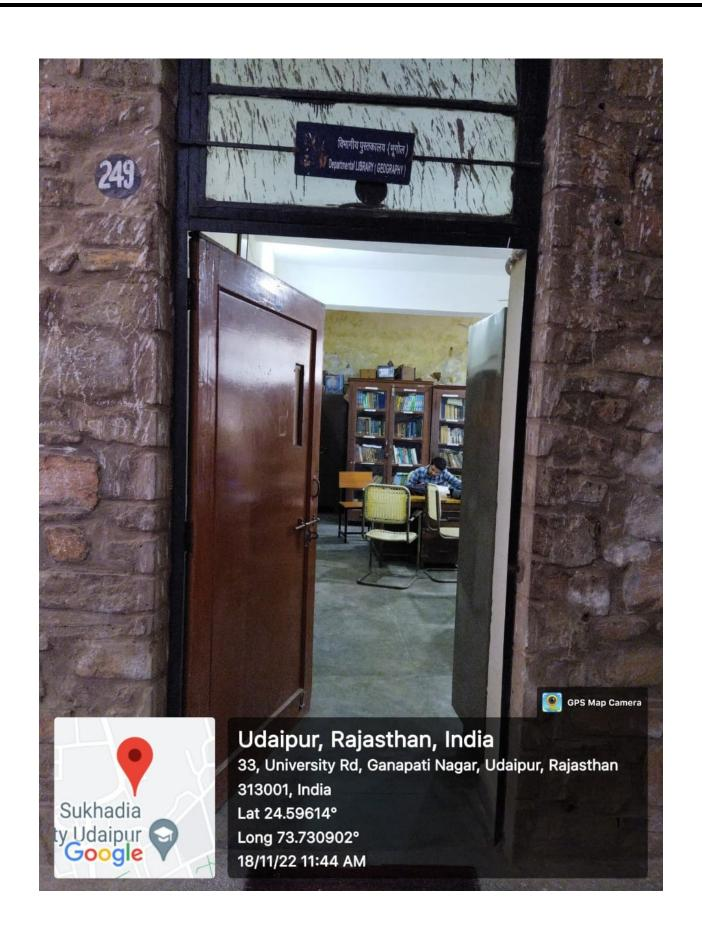
### Udaipur, Rajasthan, India

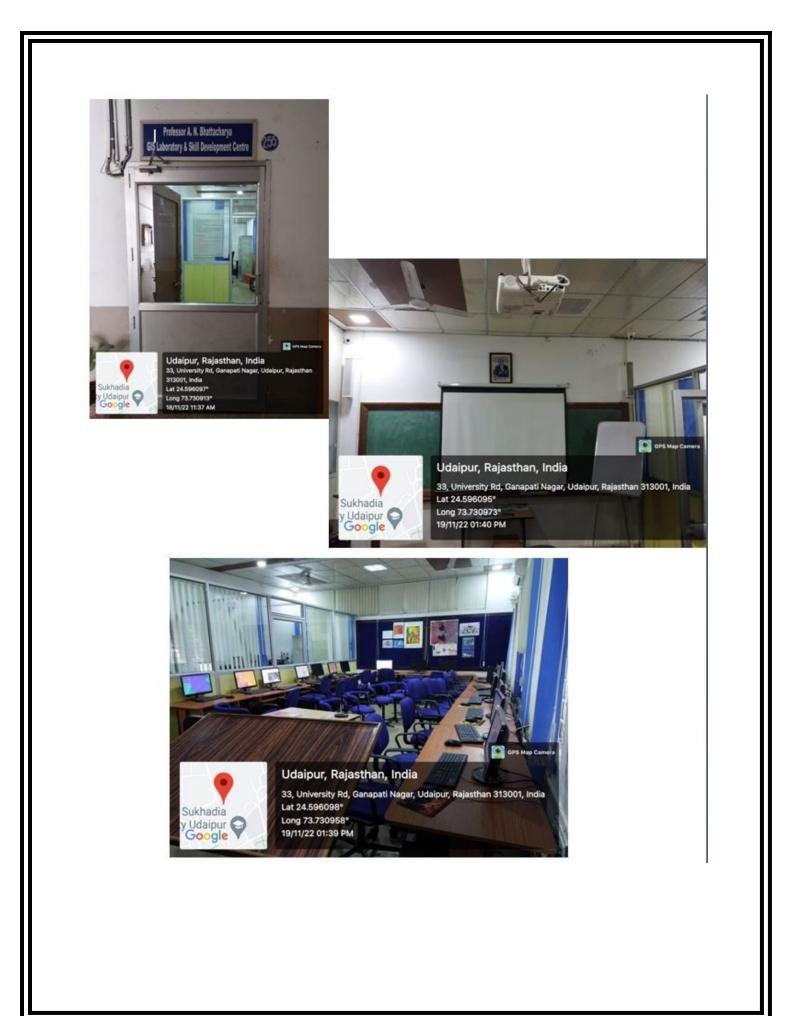
M.L.S.U., 51, Saraswati Marg, Mahaveer Colony, G-3, Saraswati Marg, Govindpura, Subhash Nagar, Udaipur, Rajasthan 313001, India Lat 24.580435° Long 73.71338° 16/11/22 02:05 PM GMT +05:30




## • Department of Geography



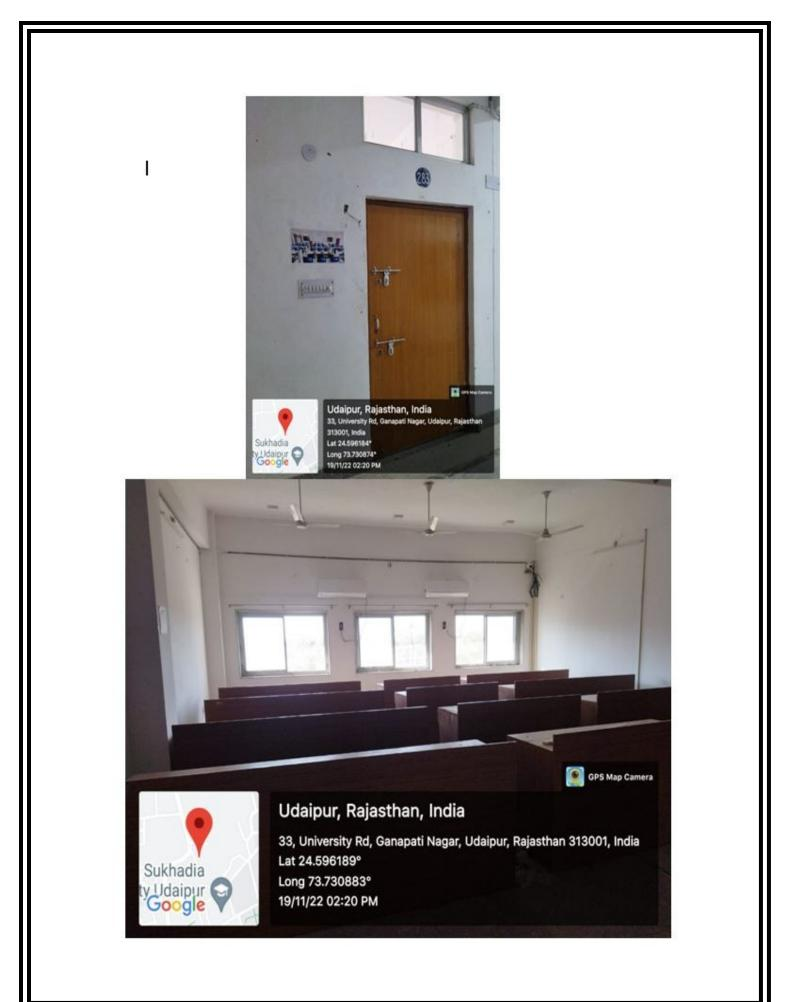














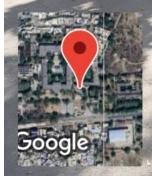
## **Faculty of Commerce**



Udaipur, Rajasthan, India HPJ7+546, Behind MB Commerce College, Shiv Park Colony, Shakti Nagar, Udaipur, Rajasthan 313001, India Lat 24.580687° Long 73.712195° 30/11/22 12:39 PM GMT +05:30

일 GPS Map Camera





Udaipur, Rajasthan, India HPJ6+3X4, Shiv Park Colony, Shakti Nagar, Udaipur, Rajasthan 313001, India Lat 24.580522° Long 73.712044° 30/11/22 12:52 PM GMT +05:30

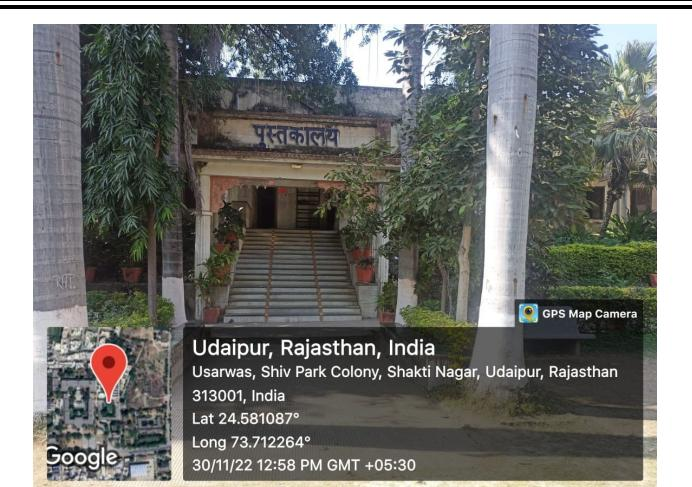
👰 GPS Map Camera

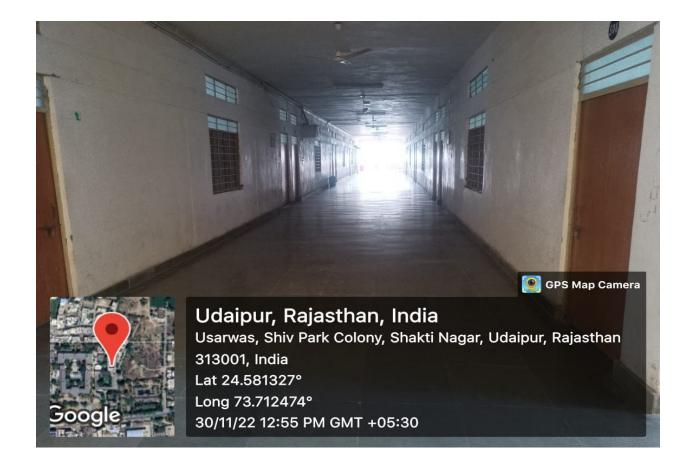
👰 GPS Map Camera

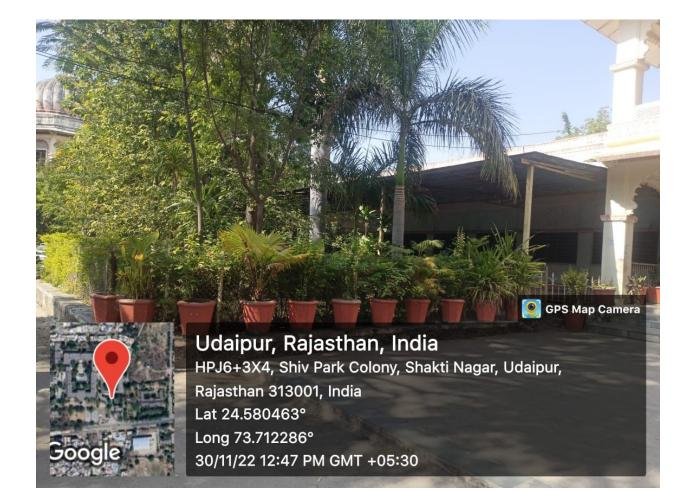


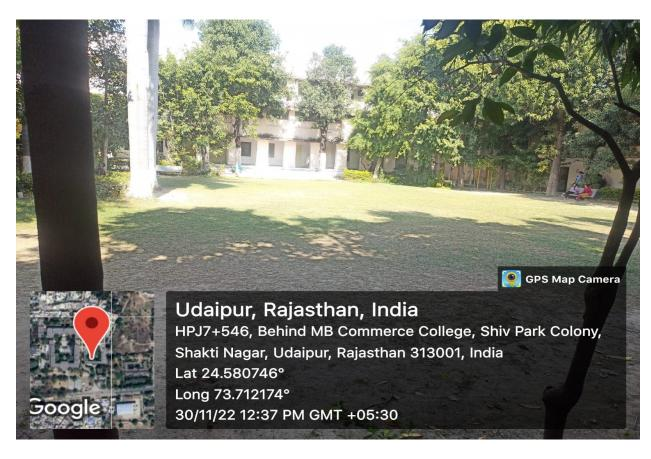
Udaipur, Rajasthan, India Maharana Bhupal Campus, HPJ6+9MF, Durga Nursery Road, Shiv

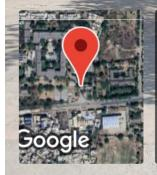
Park Colony, Shakti Nagar, Udaipur, Rajasthan 313001, India Lat 24.580702° Long 73.712076° 30/11/22 12:50 PM GMT +05:30





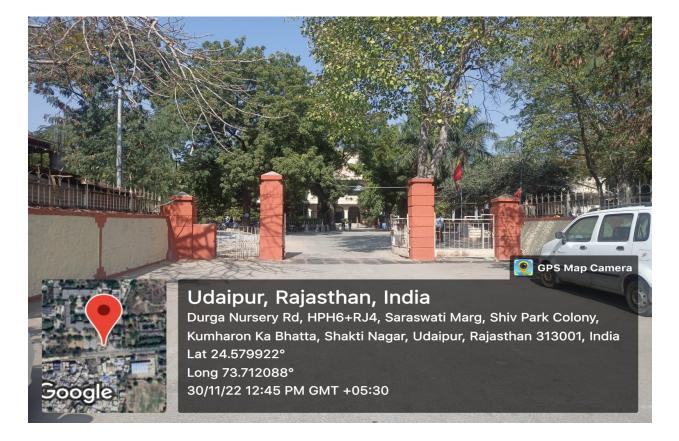







Udaipur, Rajasthan, India HPJ6+3X4, Shiv Park Colony, Shakti Nagar, Udaipur, Rajasthan 313001, India Lat 24.580212° Long 73.712266° 30/11/22 12:46 PM GMT +05:30

🔮 GPS Map Camera

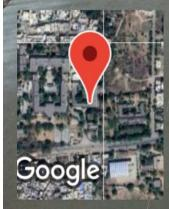




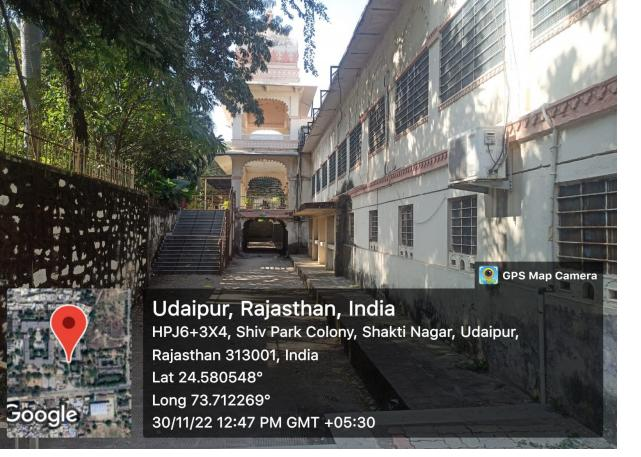
Udaipur, Rajasthan, India Maharana Bhupal Campus, HPJ6+JRF, Shiv Park Colony, Shakti Nagar, Udaipur, Rajasthan 313001, India Lat 24.581334° Long 73.712263° 30/11/22 12:57 PM GMT +05:30

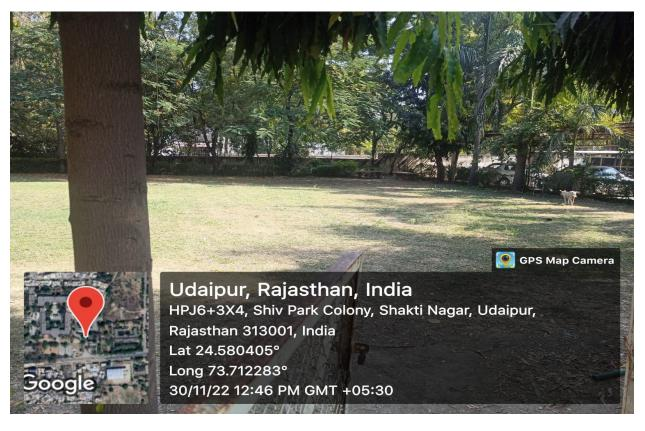
💽 GPS Map Camera






Udaipur, Rajasthan, India HPJ7+546, Behind MB Commerce College, Shiv Park Colony, Shakti Nagar, Udaipur, Rajasthan 313001, India Lat 24.580682° Long 73.712414° 30/11/22 12:39 PM GMT +05:30









Google

111

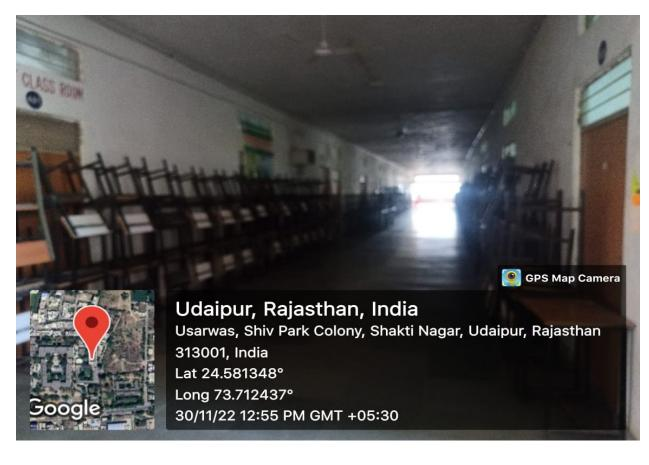
Udaipur, Rajasthan, India HPJ6+3X4, Shiv Park Colony, Shakti Nagar, Udaipur, Rajasthan 313001, India Lat 24.580271° Long 73.712261° 30/11/22 12:40 PM GMT +05:30

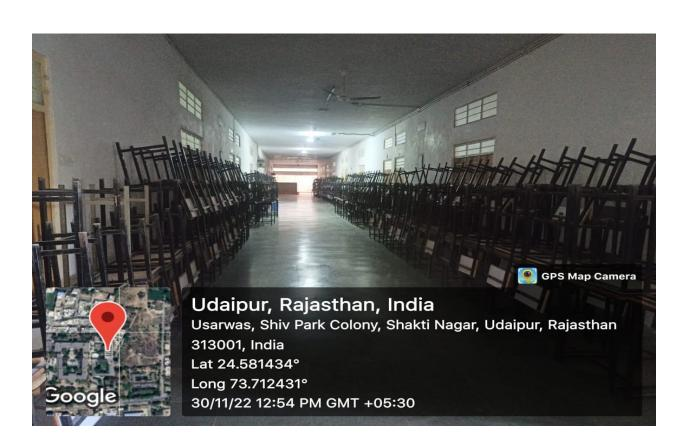
GPS Map Camera

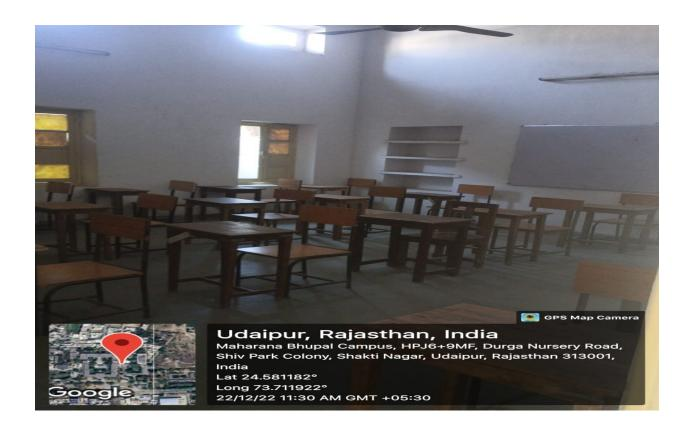



Udaipur, Rajasthan, India HPJ6+3X4, Shiv Park Colony, Shakti Nagar, Udaipur, Rajasthan 313001, India Lat 24.580453° Long 73.712278° 30/11/22 12:46 PM GMT +05:30





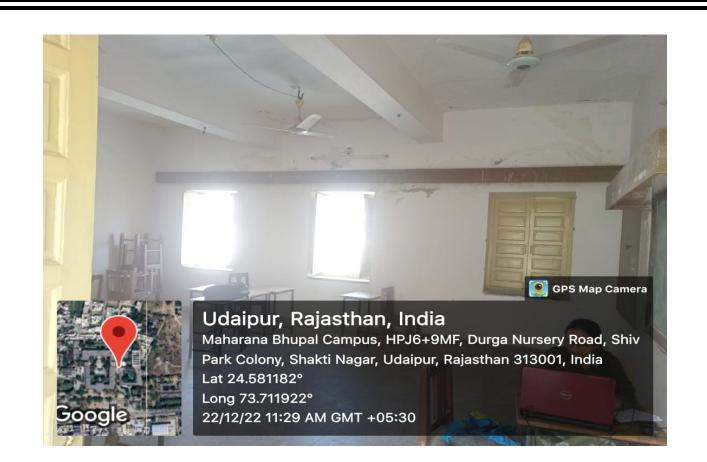


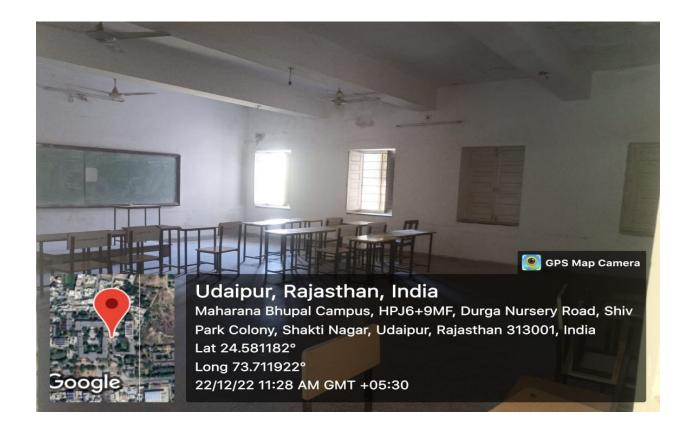


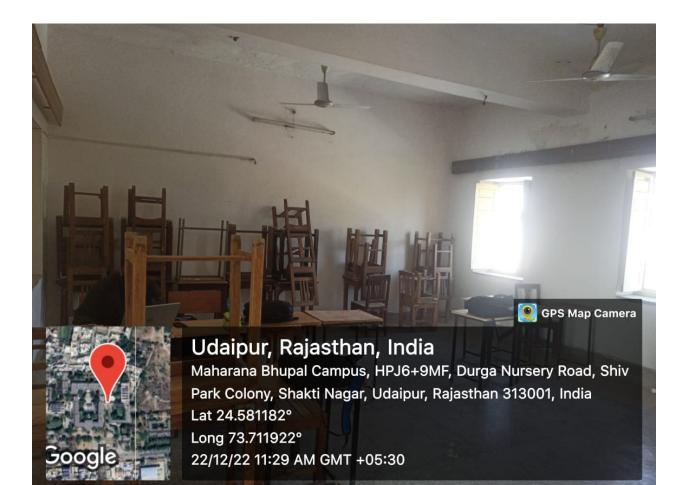


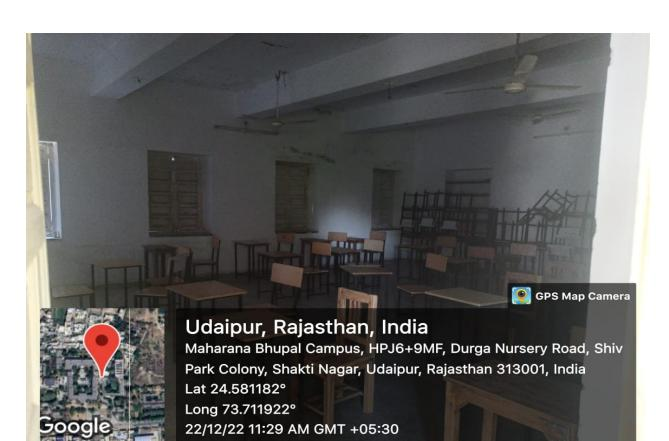
Google

HPJ7+546, Behind MB Commerce College, Shiv Park Colony, Shakti Nagar, Udaipur, Rajasthan 313001, India Lat 24.580603° Long 73.712452° 30/11/22 12:48 PM GMT +05:30

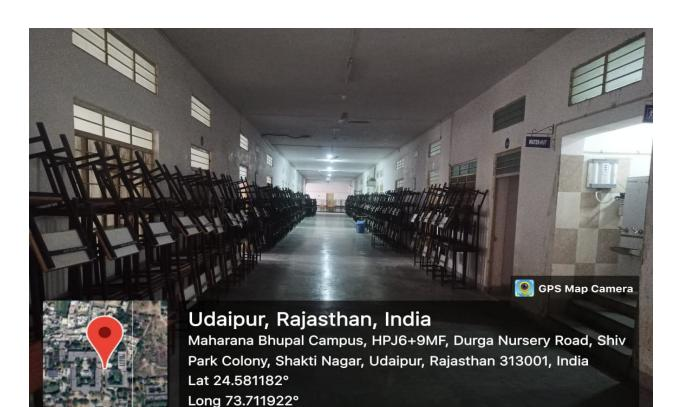


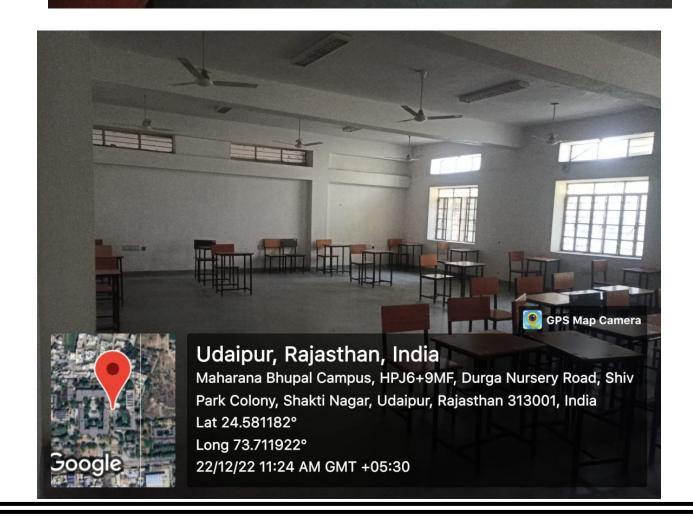













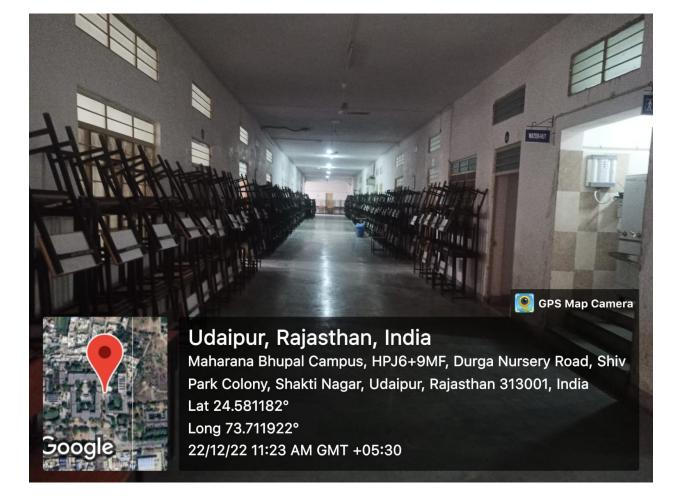
22/12/22 11:23 AM GMT +05:30

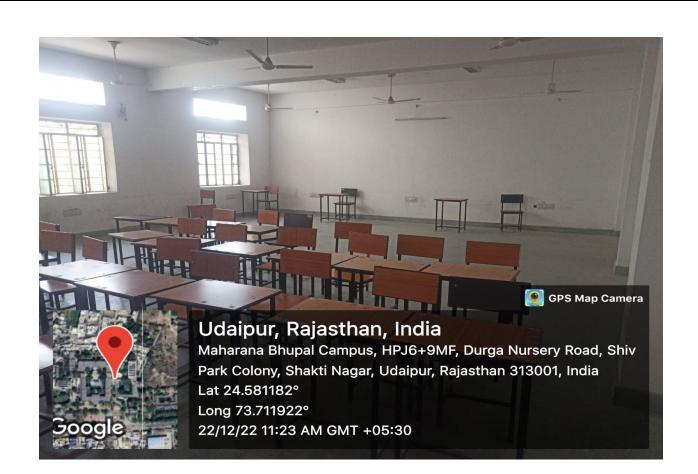
2000

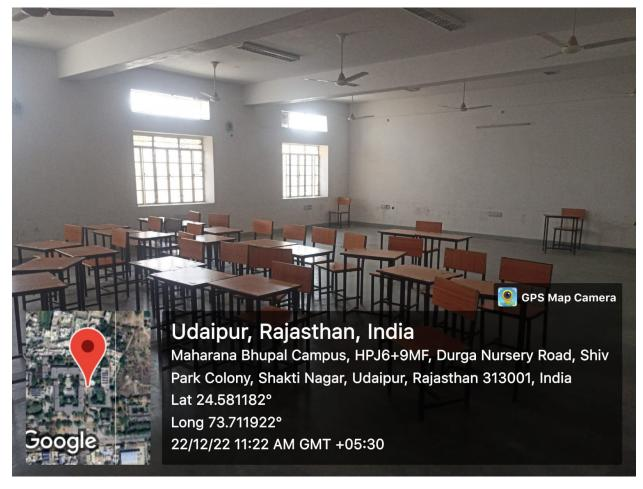


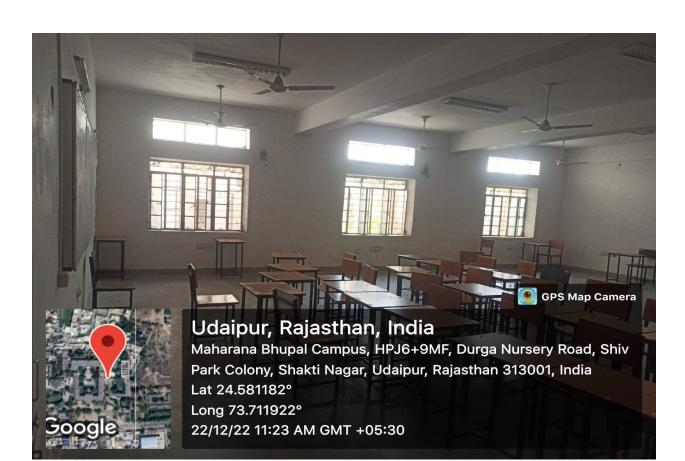


Udaipur, Rajasthan, India Maharana Bhupal Campus, HPJ6+9MF, Durga Nursery Road, Shiv Park Colony, Shakti Nagar, Udaipur, Rajasthan 313001, India Lat 24.581182° Long 73.711922° 22/12/22 11:24 AM GMT +05:30









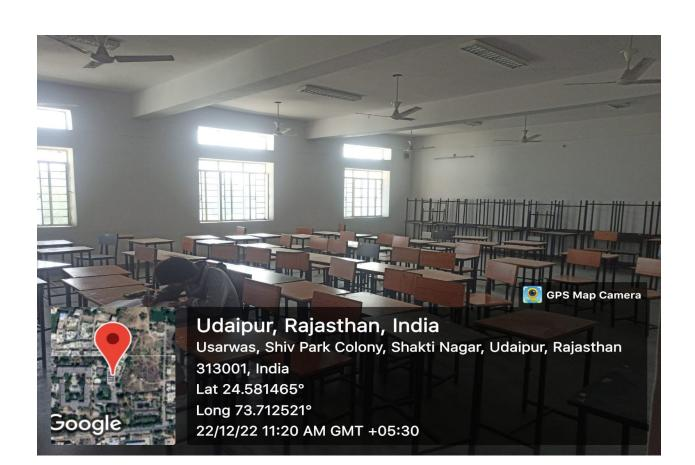


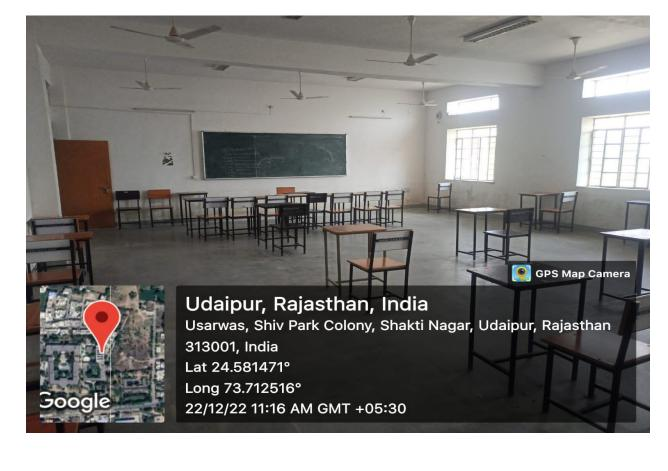






Lat 24.581358° Long 73.712505° 22/12/22 11:19 AM GMT +05:30








Udaipur, Rajasthan, India Usarwas, Shiv Park Colony, Shakti Nagar, Udaipur, Rajasthan 313001, India Lat 24.581358° Long 73.712505° 22/12/22 11:19 AM GMT +05:30

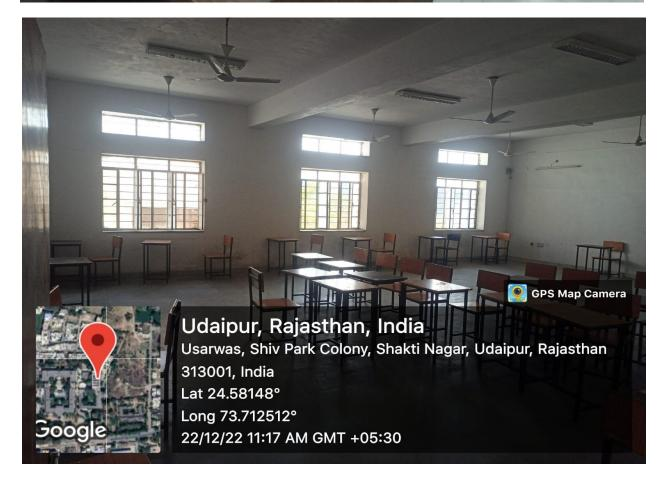
GPS Map Camera








Udaipur, Rajasthan, India Maharana Bhupal Campus, HPJ6+9MF, Durga Nursery Road, Shiv Park Colony, Shakti Nagar, Udaipur, Rajasthan 313001, India Lat 24.580556° Long 73.711965° 22/12/22 11:12 AM GMT +05:30



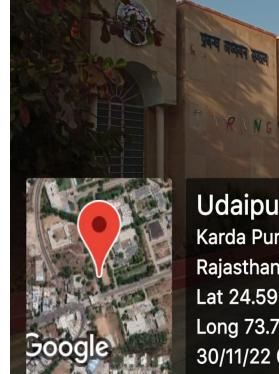


Google



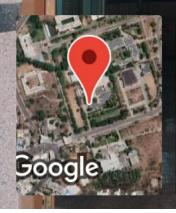


## Faculty of Management Studies



Udaipur, Rajasthan, India Karda Pur, HPVG+8QW, Pahada, Udaipur, Rajasthan 313001, India Lat 24.593342° Long 73.727322° 30/11/22 04:23 PM GMT +05:30

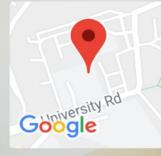
GPS Map Camera



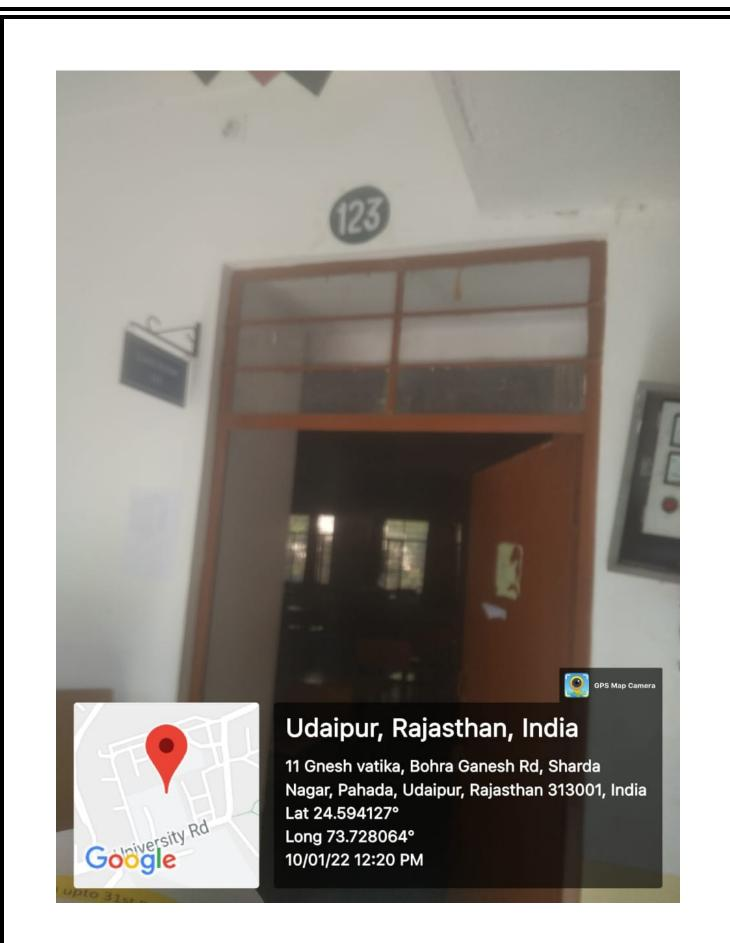
Udaipur, Rajasthan, India 11 Gnesh vatika, Bohra Ganesh Rd, Sharda Nagar, Pahada, Udaipur, Rajasthan 313001, India Lat 24.593702° Long 73.72774° 30/11/22 04:23 PM GMT +05:30

GPS Map Camera

GPS Man Ca



Udaipur, Rajasthan, India 11 Gnesh vatika, Bohra Ganesh Rd, Sharda Nagar, Pahada, Udaipur, Rajasthan 313001, India Lat 24.594078° Long 73.72815° 10/01/22 12:21 PM

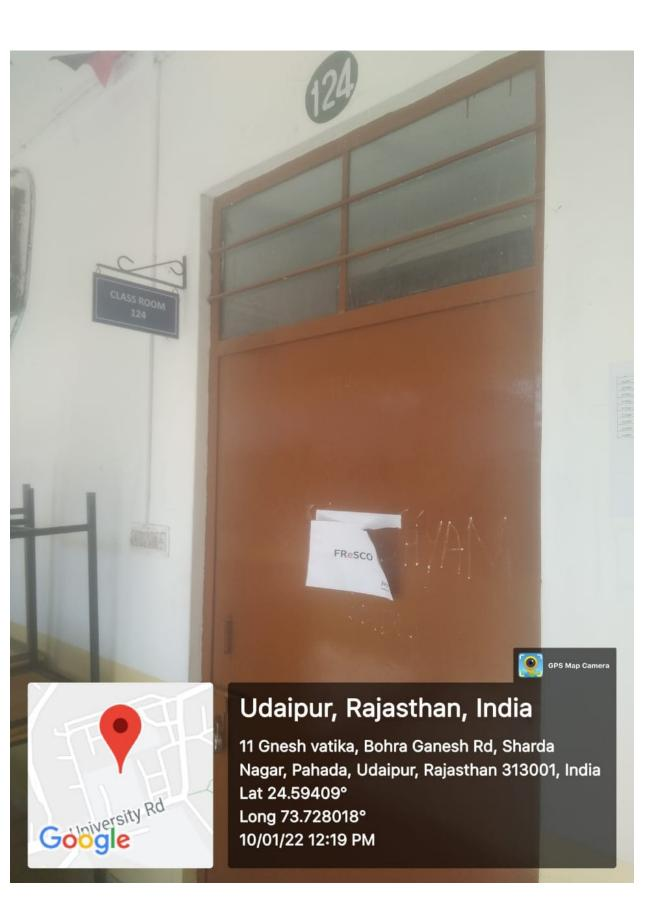


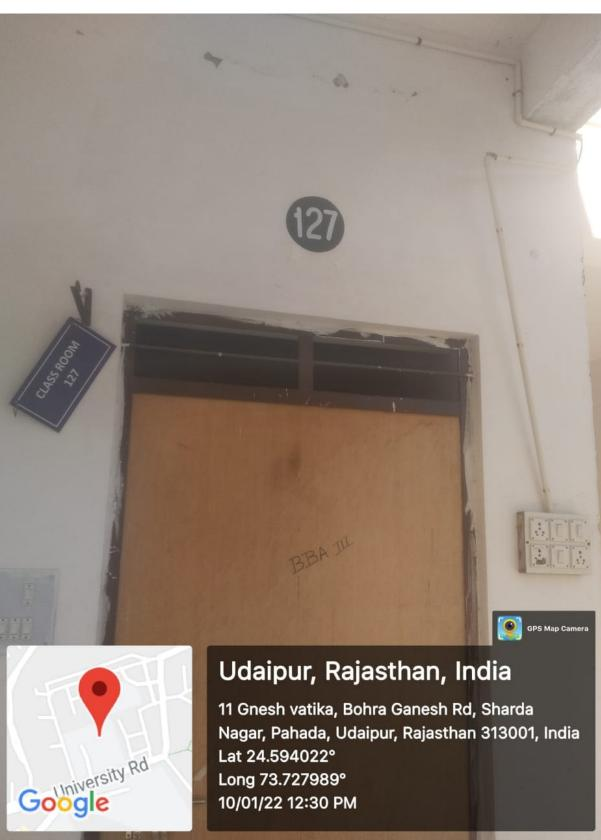
## Udaipur, Rajasthan, India

Goldiversity Rd

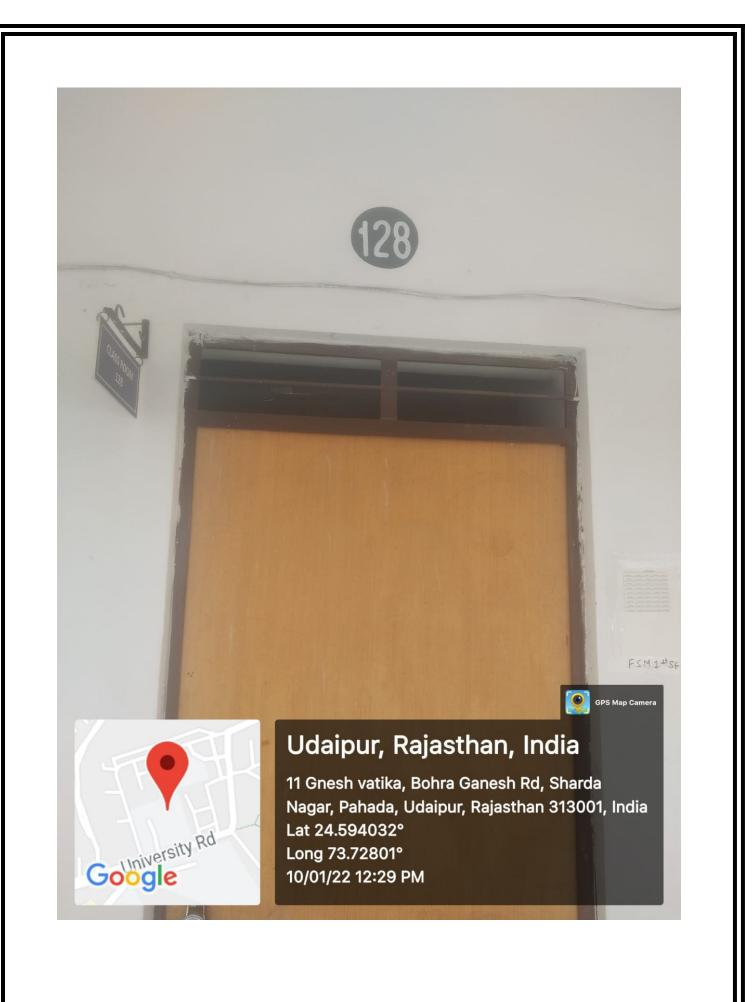
11 Gnesh vatika, Bohra Ganesh Rd, Sharda Nagar, Pahada, Udaipur, Rajasthan 313001, India Lat 24.594113° Long 73.728101° 10/01/22 12:20 PM

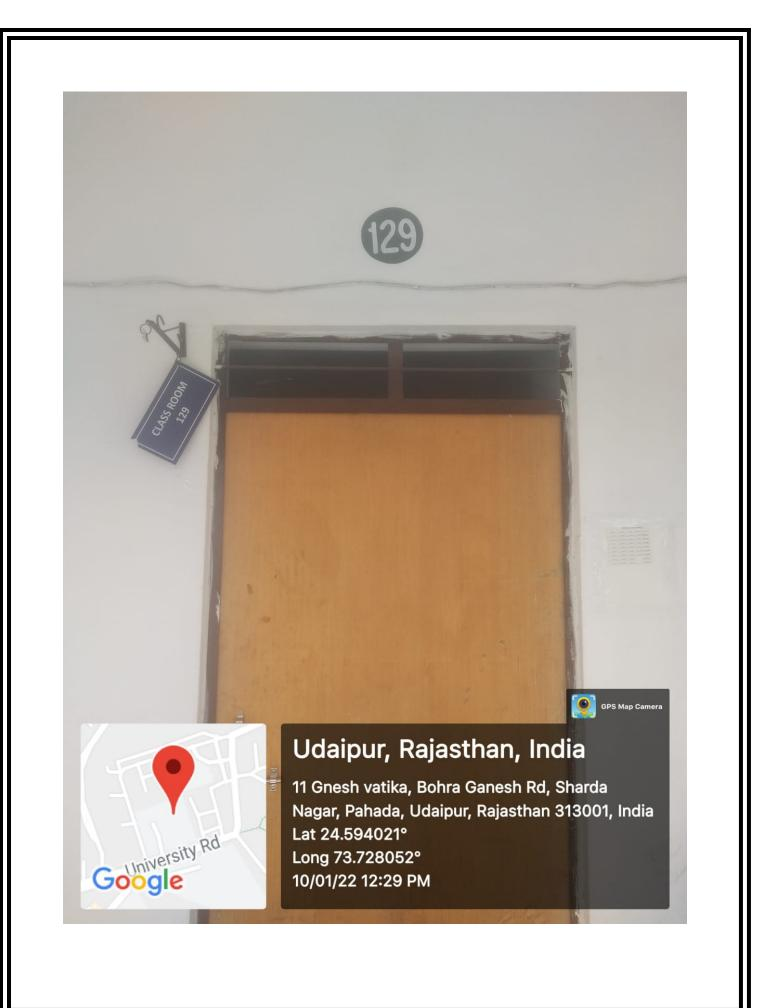
GPS Map Camera

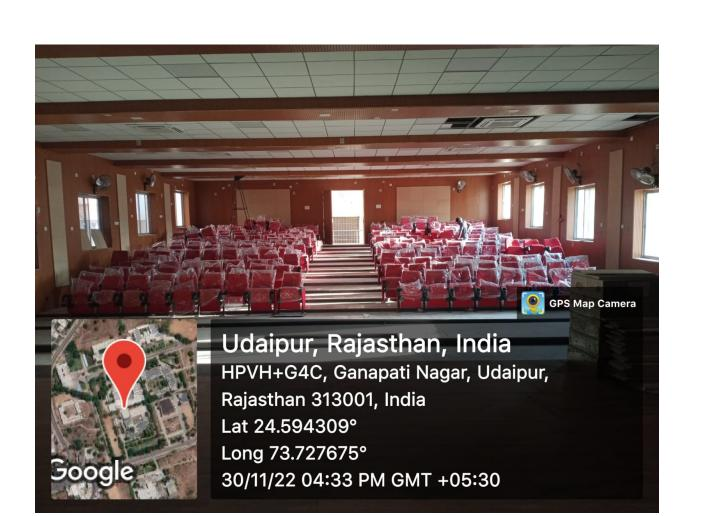




10/01/22 12:30 PM







# Udaipur, Rajasthan, India

Google


11 Gnesh vatika, Bohra Ganesh Rd, Sharda Nagar, Pahada, Udaipur, Rajasthan 313001, India Lat 24.594093° Long 73.728109° 10/01/22 12:20 PM

PLEASE WEAR MASK

THANK YOU

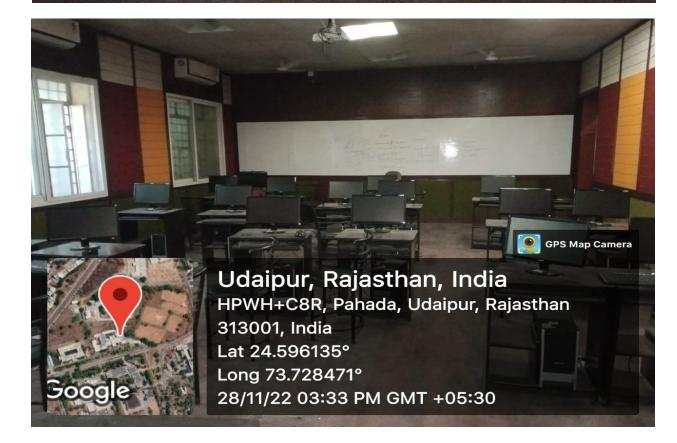
GPS Map Camera

# Tourism & Hotel Management






Udaipur, Rajasthan, India HPWH+C8R, Pahada, Udaipur, Rajasthan 313001, India Lat 24.595993° Long 73.728262° 30/11/22 04:50 PM GMT +05:30

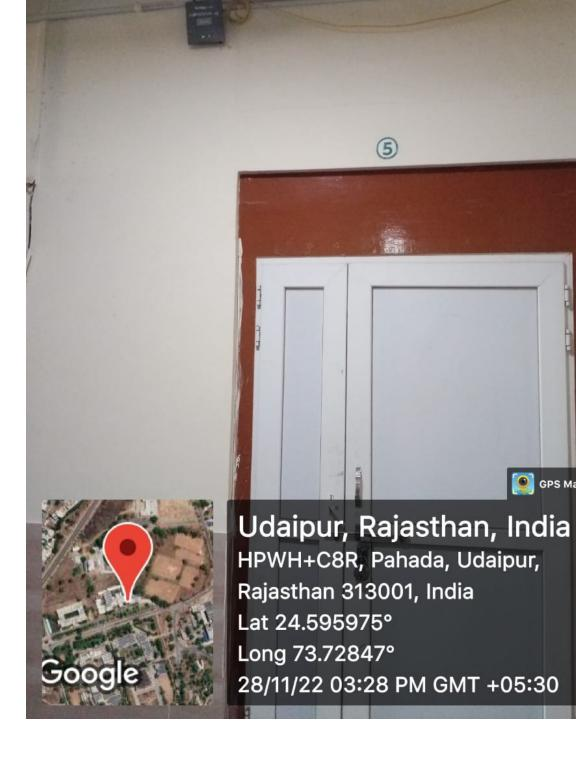


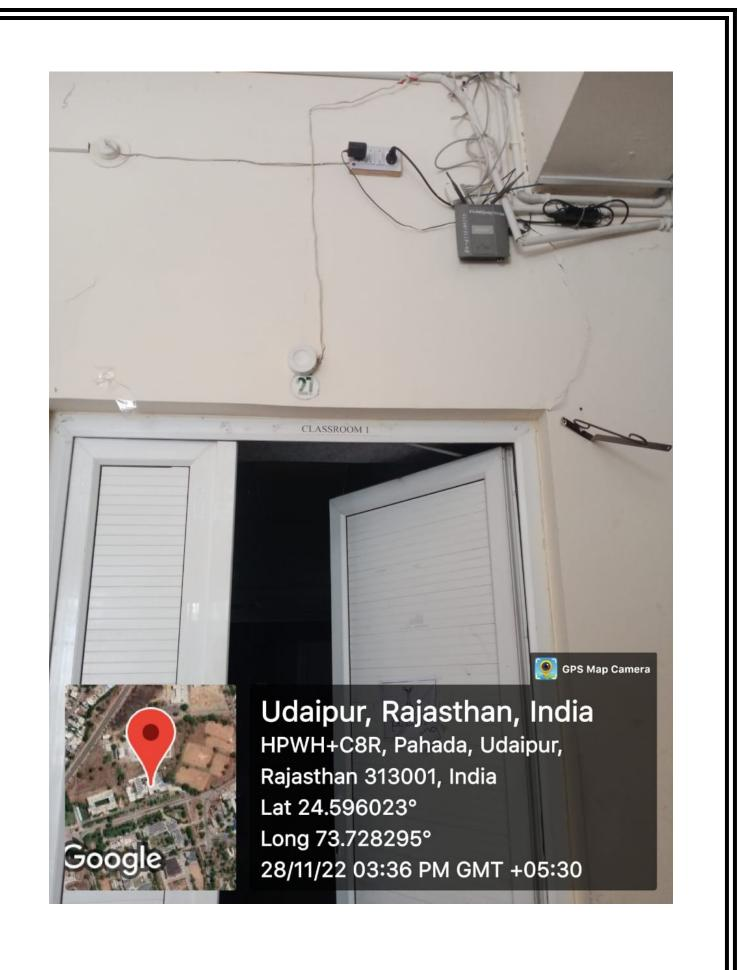
Google



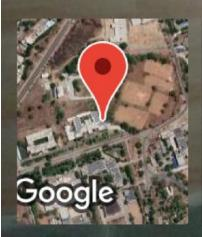
Udaipur, Rajasthan, India HPWH+C8R, Pahada, Udaipur, Rajasthan 313001, India Lat 24.596144° Long 73.728443° 28/11/22 03:35 PM GMT +05:30

GPS Map Camera



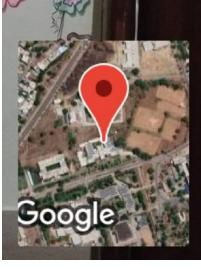


Library पुस्तकालय



Udaipur, Rajasthan, India 299 B Block, Near k V School No 1, Pahada, Udaipur, Rajasthan 313001, India Lat 24.596119° Long 73.728611° 28/11/22 03:31 PM GMT +05:30

👰 GPS Map Camera



Udaipur, Rajasthan, India HPWH+C8R, Pahada, Udaipur, Rajasthan 313001, India Lat 24.596208° Long 73.728346° 28/11/22 03:34 PM GMT +05:30

💽 GPS Map Camera



Udaipur, Rajasthan, India HPWH+C8R, Pahada, Udaipur, Rajasthan 313001, India Lat 24.596079° Long 73.728422° 28/11/22 03:32 PM GMT +05:30

👰 GPS Map Camera






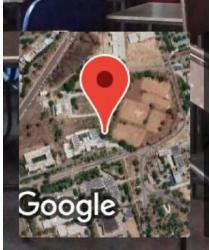
Google

Udaipur, Rajasthan, India HPWH+C8R, Pahada, Udaipur, Rajasthan 313001, India Lat 24.59603° Long 73.728241° 28/11/22 03:36 PM GMT +05:30

CETT, BHM Ganesh Pura, HPWH+87R, University Rd, Ganapati Nagar, Udaipur, Rajasthan 313001, India Lat 24.595866° Long 73.728358° 28/11/22 03:29 PM GMT +05:30

Acres 1






Udaipur, Rajasthan, India 299 B Block, Near k V School No 1, Pahada, Udaipur, Rajasthan 313001, India Lat 24.596225° Long 73.728701° 28/11/22 03:30 PM GMT +05:30



Udaipur, Rajasthan, India HPWH+C8R, Pahada, Udaipur, Rajasthan 313001, India Lat 24.59614° Long 73.728437° 28/11/22 03:35 PM GMT +05:30

👰 GPS Map Camera



## Udaipur, Rajasthan, India

Google

=

CETT, BHM Ganesh Pura, HPWH+87R, University Rd, Ganapati Nagar, Udaipur, Rajasthan 313001, India Lat 24.595866° Long 73.728358° 28/11/22 03:29 PM GMT +05:30

52

GPS Map Camera

# Facultyof Engineering & Technology




Google

💽 GPS Map Camera






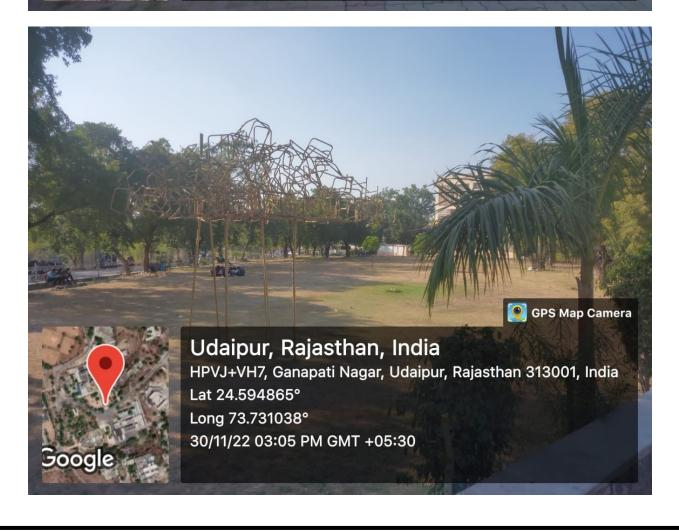


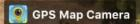


# **Faculty of Humanities**



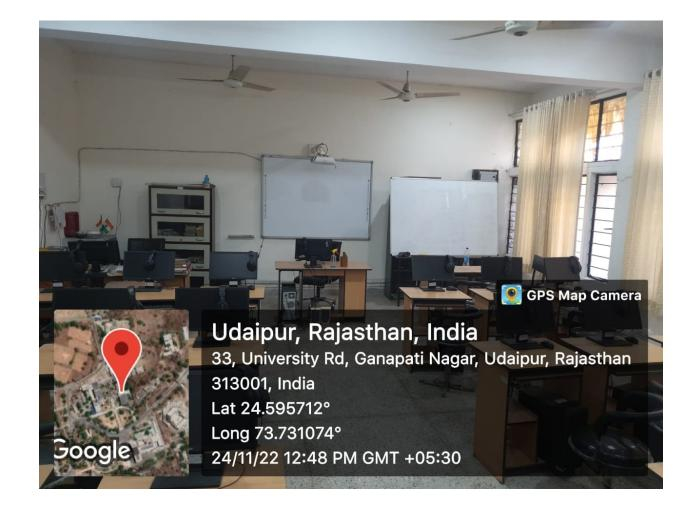









Udaipur, Rajasthan, India HPVJ+VH7, Ganapati Nagar, Udaipur, Rajasthan 313001, India Lat 24.59491° Long 73.731021° 30/11/22 03:06 PM GMT +05:30





# Udaipur, Rajasthan, India

HPWJ+652, walking Track, Beside MLS University, Ganapati Nagar, Udaipur, Rajasthan 313001, India Lat 24.595511° Long 73.730476° 22/12/22 11:08 AM GMT +05:30

### Udaipur, Rajasthan, India

HPWJ+652, walking Track, Beside MLS University, Ganapati Nagar, Udaipur, Rajasthan 313001, India Lat 24.595501° Long 73.730433° 22/12/22 11:06 AM GMT +05:30

Google



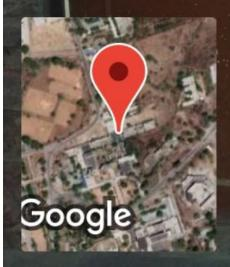


Udaipur, Rajasthan, India 33, University Rd, Ganapati Nagar, Udaipur, Rajasthan 313001, India Lat 24.59569° Long 73.731133° 22/12/22 11:00 AM GMT +05:30

## Udaipur, Rajasthan, India

HPWJ+652, walking Track, Beside MLS University, Ganapati Nagar, Udaipur, Rajasthan 313001, India Lat 24.595602° Long 73.73043° 22/12/22 11:05 AM GMT +05:30

Google




158

Udaipur, Rajasthan, India 33, University Rd, Ganapati Nagar, Udaipur, Rajasthan 313001, India Lat 24.596109° Long 73.73096° 22/12/22 10:52 AM GMT +05:30

🧕 GPS Map Camera

160



Udaipur, Rajasthan, India 33, University Rd, Ganapati Nagar, Udaipur, Rajasthan 313001, India Lat 24.596097° Long 73.730902° 22/12/22 10:51 AM GMT +05:30



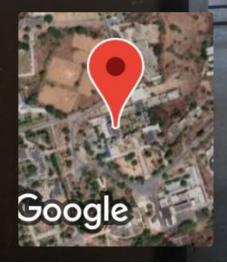
Goog

NATION

# Udaipur, Rajasthan, India

HPWJ+652, walking Track, Beside MLS University, Ganapati Nagar, Udaipur, Rajasthan 313001, India Lat 24.59559° Long 73.730752° 22/12/22 10:45 AM GMT +05:30

Google




Udaipur, Rajasthan, India

GPS Map Camera

HPWJ+652, walking Track, Beside MLS University, Ganapati Nagar, Udaipur, Rajasthan 313001, India Lat 24.595639° Long 73.730426° 22/12/22 10:46 AM GMT +05:30





## Udaipur, Rajasthan, India

HPWJ+652, walking Track, Beside MLS University, Ganapati Nagar, Udaipur, Rajasthan 313001, India Lat 24.595632° Long 73.730416° 22/12/22 12:19 PM GMT +05:30





# Udaipur, Rajasthan, India

HPWJ+652, walking Track, Beside MLS University, Ganapati Nagar, Udaipur, Rajasthan 313001, India Lat 24.595615° Long 73.730431° 22/12/22 12:18 PM GMT +05:30

# Udaipur, Rajasthan, India

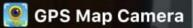
HPWJ+652, walking Track, Beside MLS University, Ganapati Nagar, Udaipur, Rajasthan 313001, India Lat 24.595626° Long 73.730737° 22/12/22 12:17 PM GMT +05:30

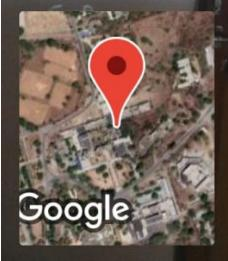
000



Udaipur, Rajasthan, India

HPWJ+652, walking Track, Beside MLS University, Ganapati Nagar, Udaipur, Rajasthan 313001, India Lat 24.595585° Long 73.730751° 22/12/22 12:16 PM GMT +05:30





Udaipur, Rajasthan, India 33, University Rd, Ganapati Nagar, Udaipur, Rajasthan 313001, India Lat 24.595883° Long 73.731029° 22/12/22 12:14 PM GMT +05:30

## Udaipur, Rajasthan, India


HPWJ+652, walking Track, Beside MLS University, Ganapati Nagar, Udaipur, Rajasthan 313001, India Lat 24.595336° Long 73.730406° 22/12/22 12:10 PM GMT +05:30

# Udaipur, Rajasthan, India

HPWJ+652, walking Track, Beside MLS University, Ganapati Nagar, Udaipur, Rajasthan 313001, India Lat 24.59535° Long 73.730402° 22/12/22 12:11 PM GMT +05:30









दृश्य कला भवन

XIXIXIXIXIXIX XIXIXIXIXIXIX

XXXXXXXX

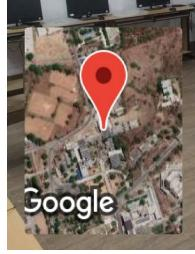


Google

Google


CPS Map Camera Udaipur, Rajasthan, India 33, University Rd, Ganapati Nagar, Udaipur, Rajasthan 313001, India Lat 24.596196° Long 73.731198° 19/11/22 02:24 PM GMT +05:30


01/12/22 03:10 PM GMT +05:30



Udaipur, Rajasthan, India 33, University Rd, Ganapati Nagar, Udaipur, Rajasthan 313001, India Lat 24.596154° Long 73.730857° 19/11/22 02:12 PM GMT +05:30

GPS Map Camera





Department of Music

Udaipur, Rajasthan, India HPWJ+9Q4, Pahada, Udaipur, Rajasthan 313001, India Lat 24.596296° Long 73.731478° 25/11/22 02:38 PM GMT +05:30

GPS Map Camera

0







Udaipur, Rajasthan, India 33, University Rd, Ganapati Nagar, Udaipur, Rajasthan 313001, India Lat 24.595571° Long 73.731047° 14/02/24 12:02 PM GMT +05:30














14/02/24 03:21 PM GMT +05:30











# Faculty of Social Science



Long 73.730916° 30/11/22 03:06 PM GMT +05:30

# Udaipur, Rajasthan, India

oogle

3

(208)

HPWJ+652, walking Track, Beside MLS University, Ganapati Nagar, Udaipur, Rajasthan 313001, India Lat 24.595516° Long 73.730473° 19/12/22 04:52 PM GMT +05:30

## Udaipur, Rajasthan, India

207

HPWJ+652, walking Track, Beside MLS University, Ganapati Nagar, Udaipur, Rajasthan 313001, India Lat 24.595491° Long 73.730414° 19/12/22 04:52 PM GMT +05:30

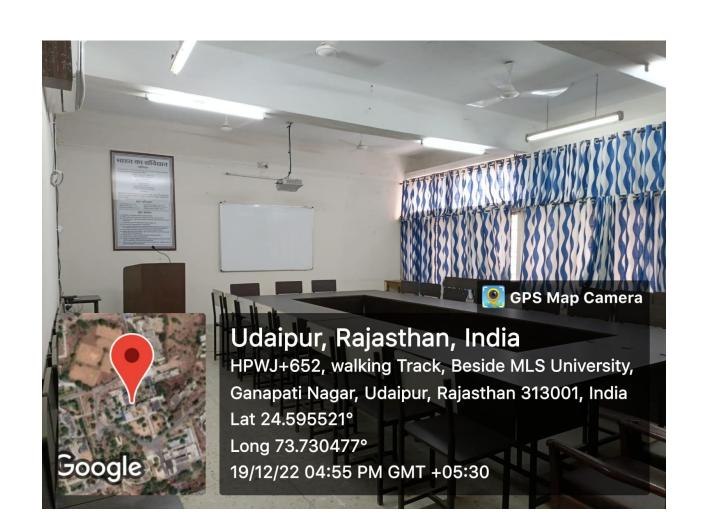
## Udaipur, Rajasthan, India

Google

232)

SMART ROOM Developed under Rusa grant

HPWJ+652, walking Track, Beside MLS University, Ganapati Nagar, Udaipur, Rajasthan 313001, India Lat 24.595514° Long 73.730379° 19/12/22 04:53 PM GMT +05:30



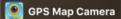


### Udaipur, Rajasthan, India HPWJ+652, walking Track, Beside MLS

23

Google

University, Ganapati Nagar, Udaipur, Rajasthan 313001, India Lat 24.595537° Long 73.730465° 19/12/22 04:54 PM GMT +05:30



शब्द प्रवाह PRINT MEDIA LAB

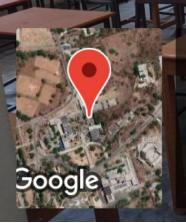


Udaipur, Rajasthan, India HPWJ+652, walking Track, Beside MLS University, Ganapati Nagar, Udaipur, Rajasthan 313001, India Lat 24.595587° Long 73.730813° 23/11/22 03:09 PM GMT +05:30



Udaipur, Rajasthan, India HPWJ+652, walking Track, Beside MLS University, Ganapati Nagar, Udaipur, Rajasthan 313001, India Lat 24.59558° Long 73.730806° 23/11/22 03:09 PM GMT +05:30

💽 GPS Map Camera



Google


Udaipur, Rajasthan, India 33, University Rd, Ganapati Nagar, Udaipur, Rajasthan 313001, India Lat 24.595938° Long 73.730986° 24/11/22 01:23 PM GMT +05:30

GPS Map Camera

🗿 GPS Map Camera

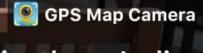
Udaipur, Rajasthan, India 33, University Rd, Ganapati Nagar, Udaipur, Rajasthan 313001, India Lat 24.596112° Long 73.730889° 24/11/22 01:28 PM GMT +05:30







Udaipur, Rajasthan, India 33, University Rd, Ganapati Nagar, Udaipur, Rajasthan 313001, India Lat 24.595845° Long 73.730956° 22/11/22 03:04 PM GMT +05:30



Udaipur, Rajasthan, India 33, University Rd, Ganapati Nagar, Udaipur, Rajasthan 313001, India Lat 24.595653° Long 73.73099° 22/11/22 03:04 PM GMT +05:30

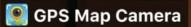
Goog

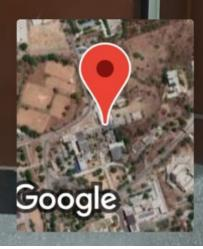
6.0



Udaipur, Rajasthan, India 33, University Rd, Ganapati Nagar, Udaipur, Rajasthan 313001, India Lat 24.596072° Long 73.730916° 22/11/22 03:01 PM GMT +05:30

💽 GPS Map Camera



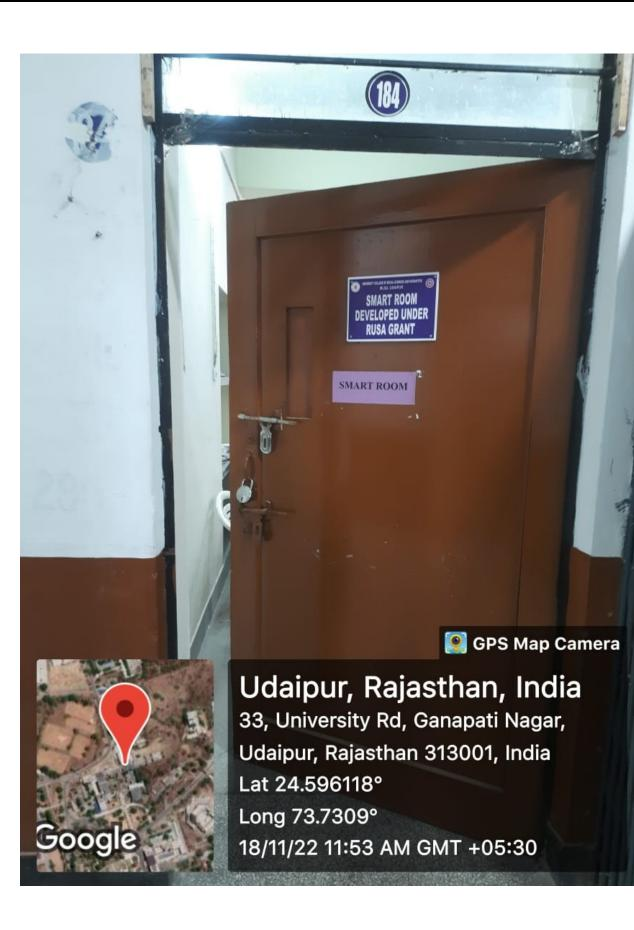


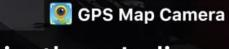
Udaipur, Rajasthan, India 33, University Rd, Ganapati Nagar, Udaipur, Rajasthan 313001, India Lat 24.596108° Long 73.73089° 18/11/22 11:58 AM GMT +05:30

185

R R C BAGRI

PSYCHOLOGIC 1







Udaipur, Rajasthan, India 33, University Rd, Ganapati Nagar, Udaipur, Rajasthan 313001, India Lat 24.596133° Long 73.730889° 18/11/22 11:54 AM GMT +05:30

#### 💽 GPS Map Camera

## Udaipur, Rajasthan, India


HPWJ+652, walking Track, Beside MLS University, Ganapati Nagar, Udaipur, Rajasthan 313001, India Lat 24.595432° Long 73.730327° 22/11/22 02:47 PM GMT +05:30




### Udaipur, Rajasthan, India


Soogle


HPWJ+652, walking Track, Beside MLS University, Ganapati Nagar, Udaipur, Rajasthan 313001, India Lat 24.59536° Long 73.730423° 22/11/22 02:48 PM GMT +05:30






















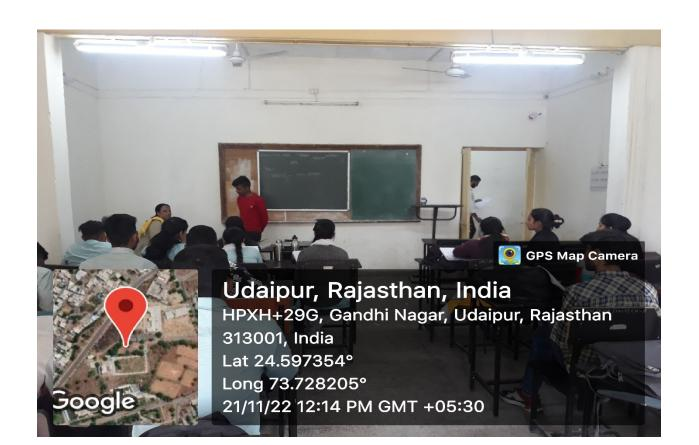
# **Faculty of Education**

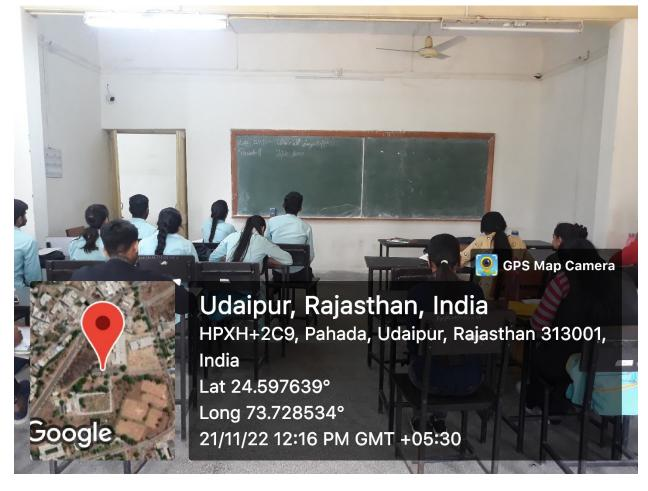
MOHANLAL SUKHADIA UNIVERSITY, UDAIPUR

Udaipur, Rajasthan, India HPXH+2C9, Pahada, Udaipur, Rajasthan 313001, India Lat 24.597472° Long 73.728533° 21/11/22 12:37 PM GMT +05:30

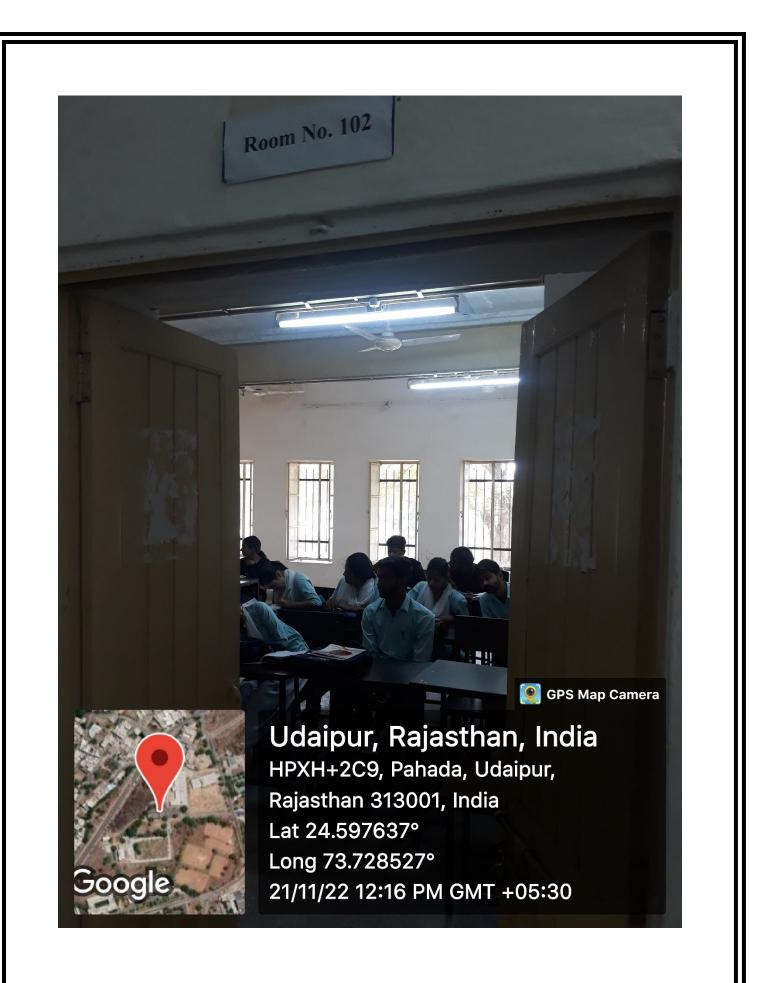
oale

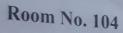
GPS Map Camera













Udaipur, Rajasthan, India HPXH+2C9, Pahada, Udaipur, Rajasthan 313001, India Lat 24.597638° Long 73.728532° 21/11/22 12:17 PM GMT +05:30

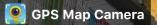
💽 GPS Map Camera

#### Udaipur, Rajasthan, India HPXH+2C9, Pahada, Udaipur, Rajasthan 313001, India Lat 24.597635° Long 73.728525° 21/11/22 12:17 PM GMT +05:30

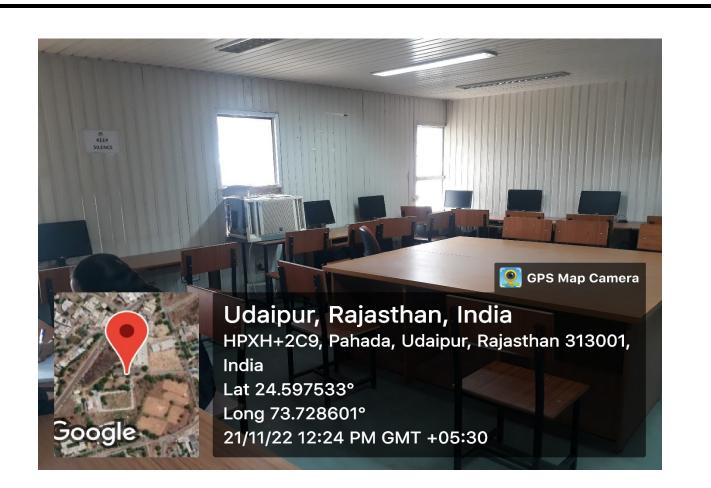
N7

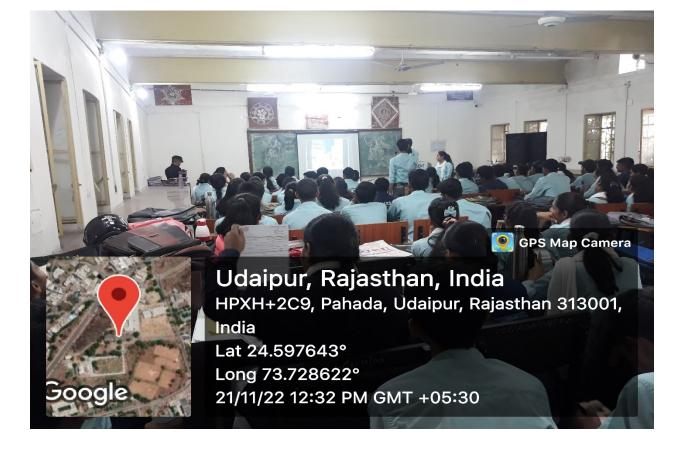
🧕 GPS Map Camera

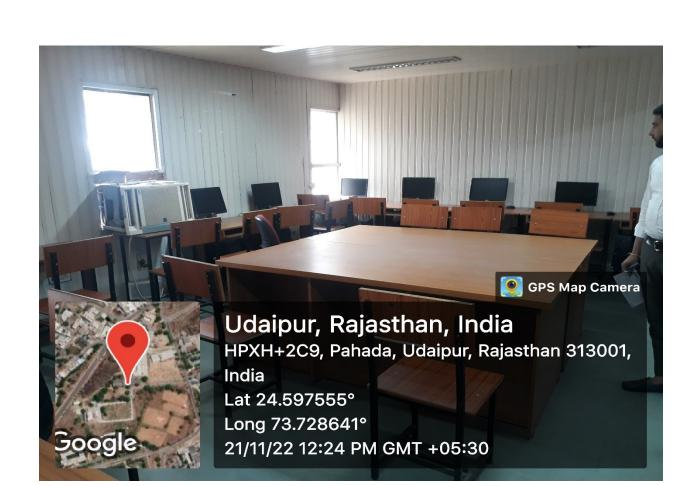


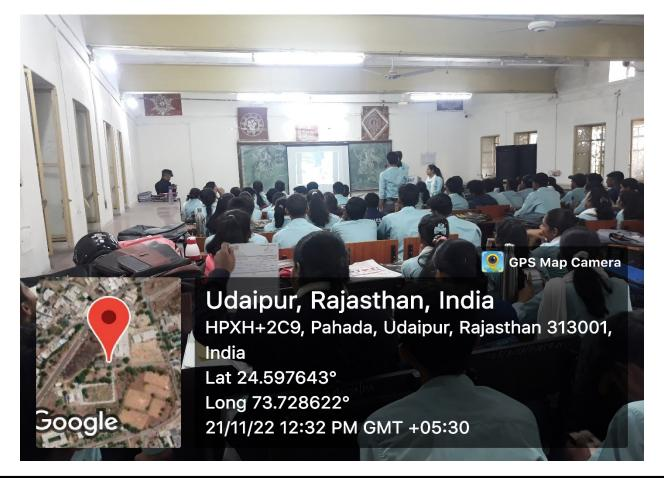


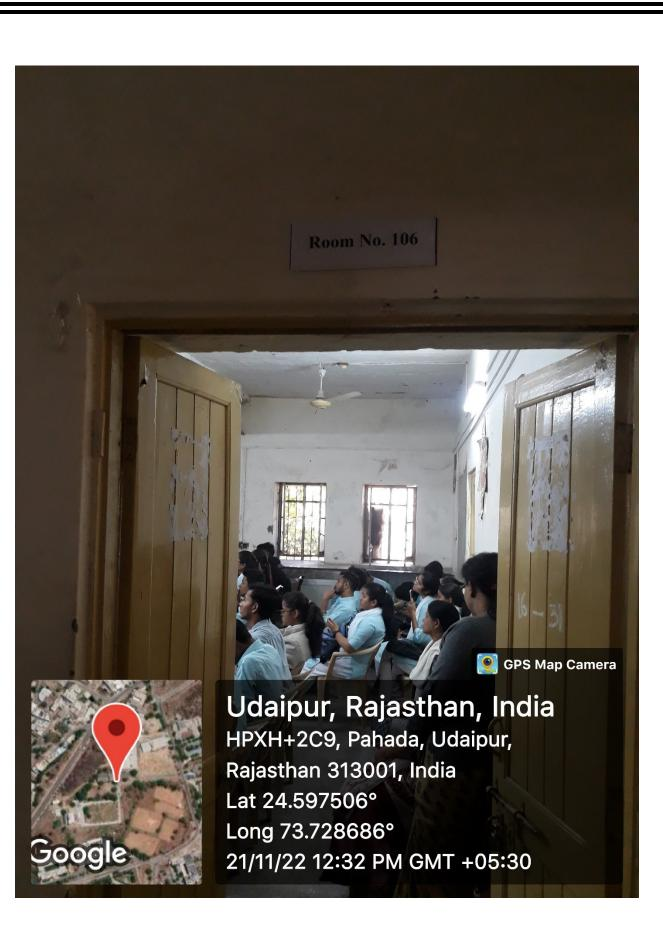
Udaipur, Rajasthan, India HPXH+2C9, Pahada, Udaipur, Rajasthan 313001, India Lat 24.597561° Long 73.72855° 21/11/22 12:22 PM GMT +05:30

















Udaipur, Rajasthan, India HPXH+2C9, Pahada, Udaipur, Rajasthan 313001, India Lat 24.5975° Long 73.728755° 21/11/22 12:32 PM GMT +05:30





Room No. 108



Udaipur, Rajasthan, India HPWG+2FV, Ganapati Nagar, Udaipur, Rajasthan 313001, India Lat 24.59499° Long 73.726144° 21/11/22 12:35 PM GMT +05:30

💽 GPS Map Camera

